CE-764

The Hermitage

Architectural Survey File

This is the architectural survey file for this MIHP record. The survey file is organized reverse-chronological (that is, with the latest material on top). It contains all MIHP inventory forms, National Register nomination forms, determinations of eligibility (DOE) forms, and accompanying documentation such as photographs and maps.

Users should be aware that additional undigitized material about this property may be found in on-site architectural reports, copies of HABS/HAER or other documentation, drawings, and the "vertical files" at the MHT Library in Crownsville. The vertical files may include newspaper clippings, field notes, draft versions of forms and architectural reports, photographs, maps, and drawings. Researchers who need a thorough understanding of this property should plan to visit the MHT Library as part of their research project; look at the MHT web site (mht.maryland.gov) for details about how to make an appointment.

All material is property of the Maryland Historical Trust.

Last Updated: 02-04-2016

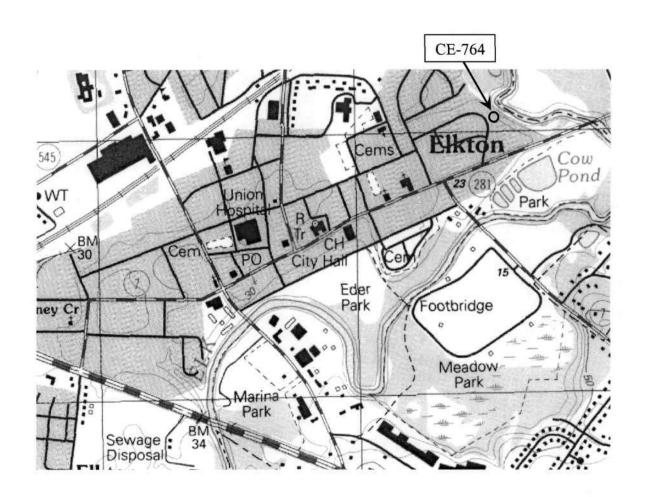
Maryland Inventory of Historic Properties (MIHP) Property Detail Report

The Hermitage Name: Inventory Number: CE-764 Property Name: The Hermitage Address: 323 Hermitage Drive Elkton Zip Code: 21921 Town: Elkton USGS Quadrangle(s): Yes Designation in GIS: CE-764 Digitized in GIS: Number of Polygons: 1 ELK Mapped on Mylar: Detail Map Code: N . Ν Within Survey District: Materials in Vertical File: Within NR District: Other: Additional Designations: National Register Preservation Easement Determinations of Eligibility Contributing Resource Determinations of Eligibility Related Inventory Numbers Related Inventory Numbers: CE-764 The Hermitage

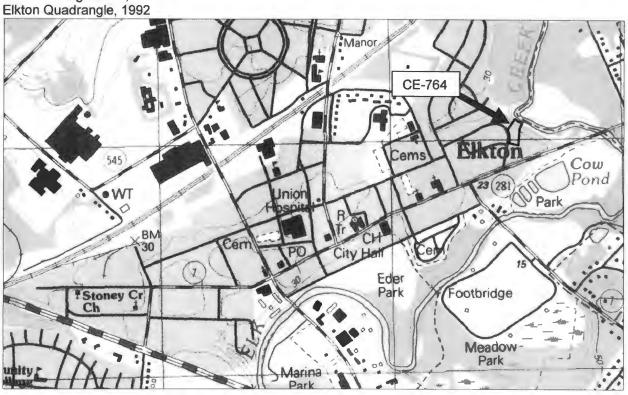
CE-764

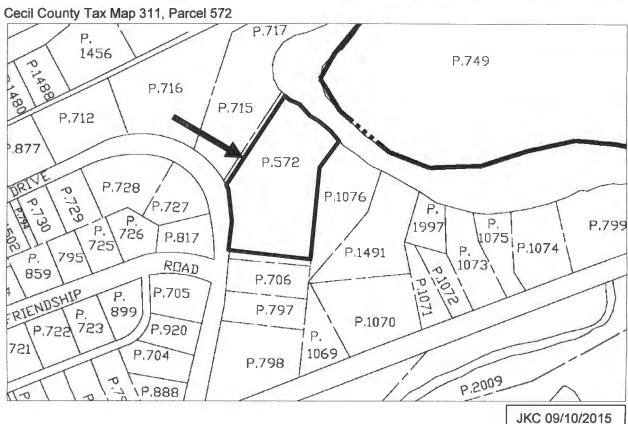
Number:

CE-764
The Hermitage
Hermitage Drive
Elkton
Elkton Quad.
Cecil County



CE-764
The Hermitage
323 Hermitage Drive, Elkton







CE- 764
The Hermitage
Hermitage Drive
Elkton
Geoffrey Henry 3/85