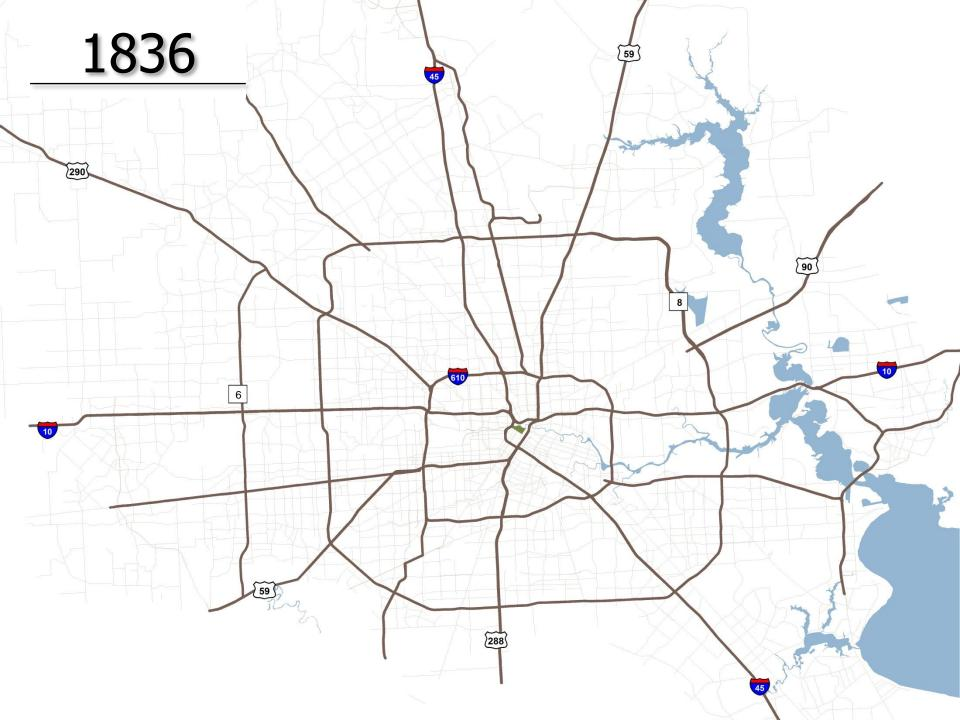
Annexations in Houston

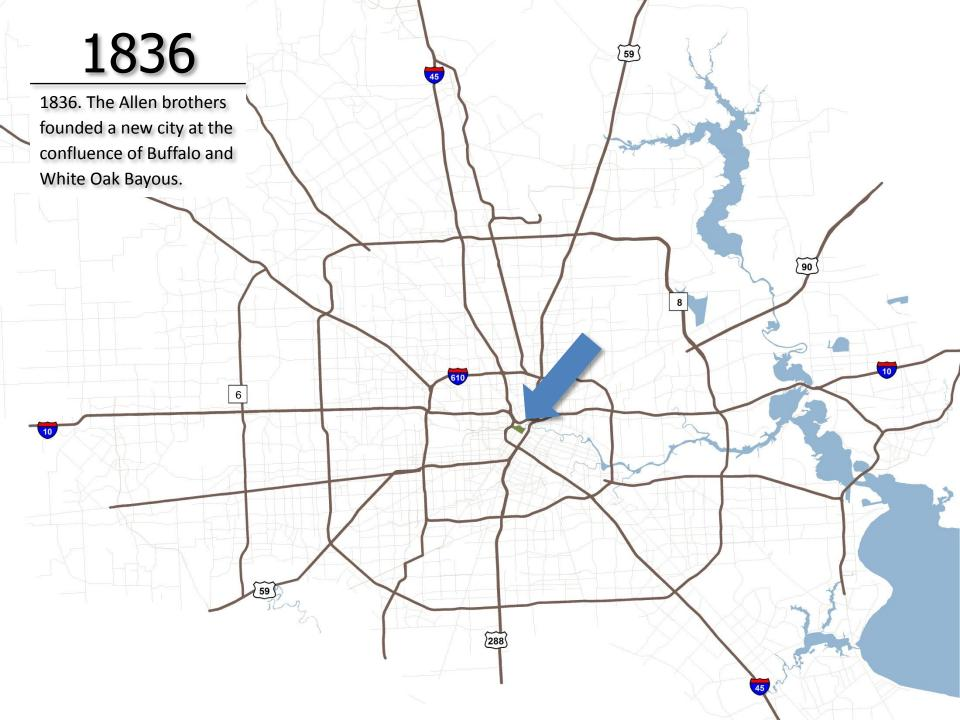
Or

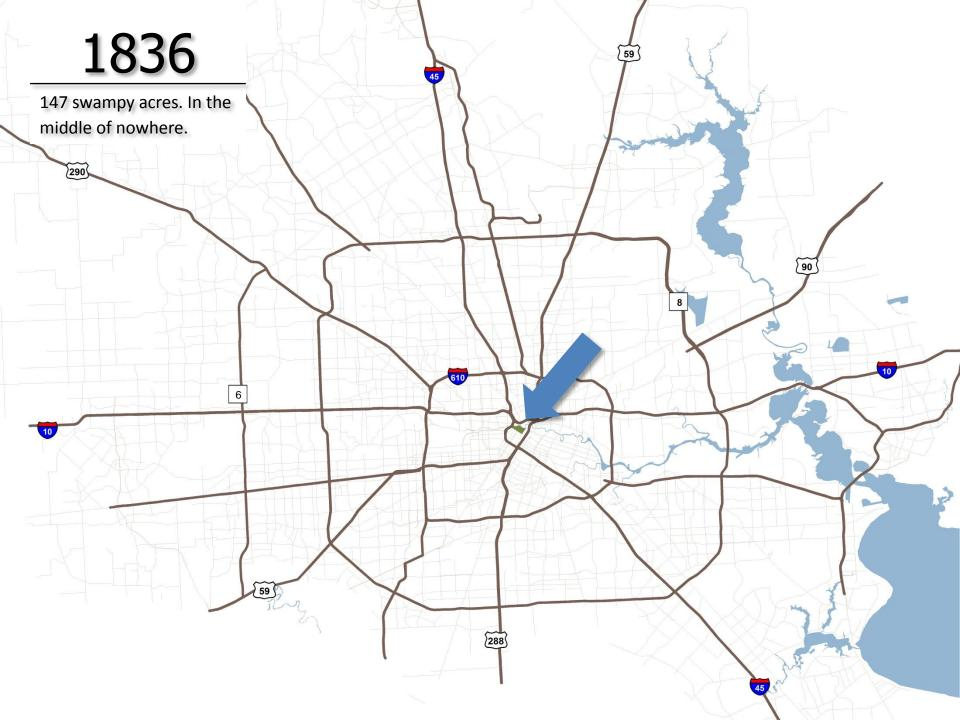
How we grew to 667 square miles in 175 years

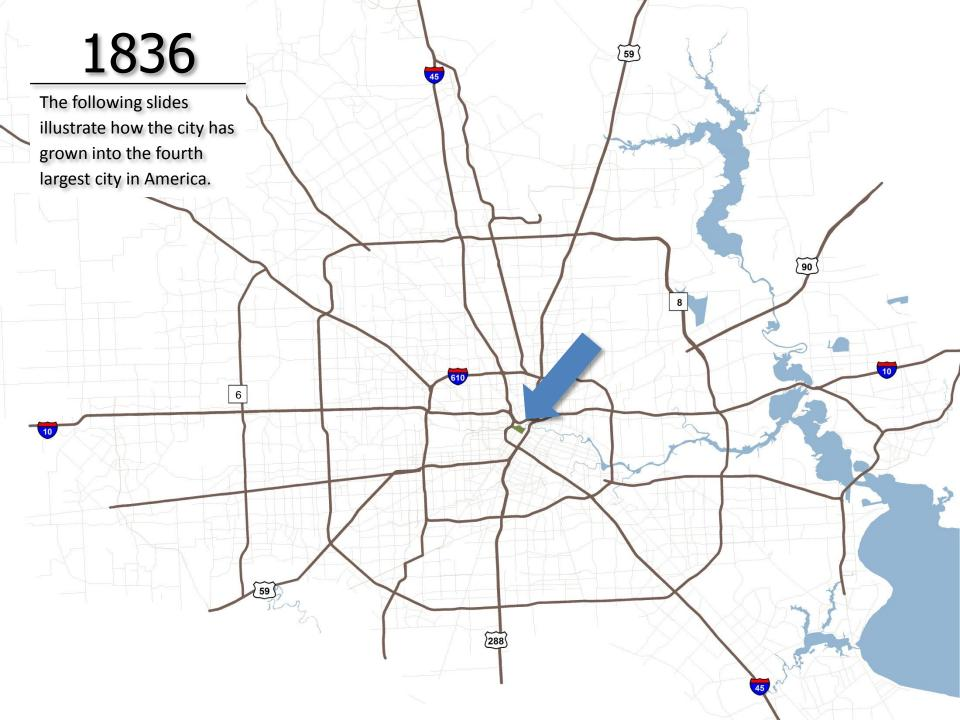


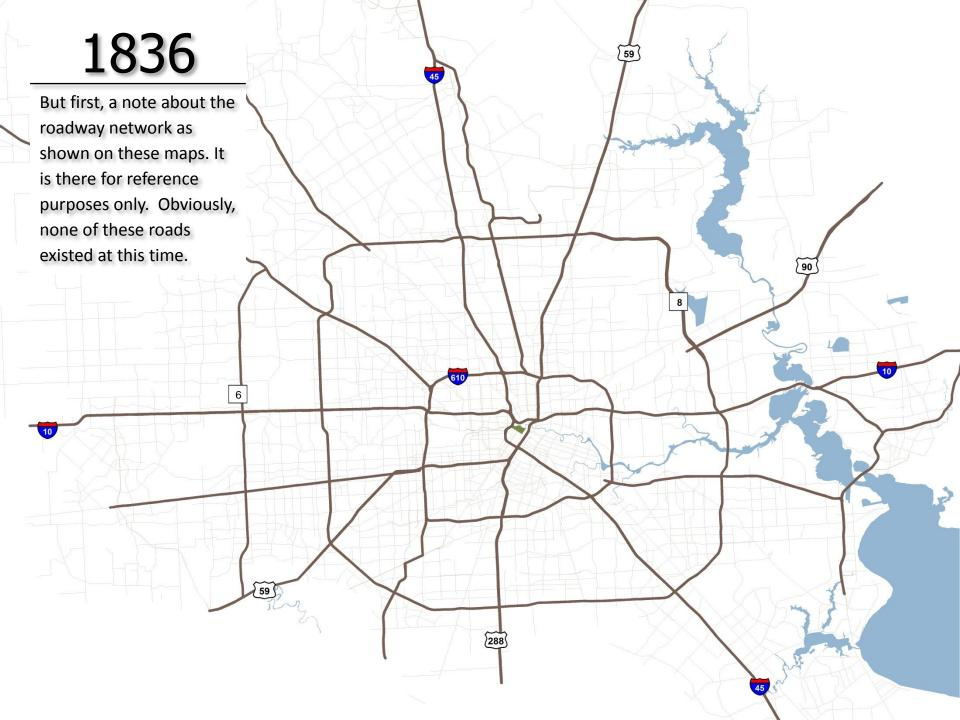
Presented by the City of Houston Planning & Development Department



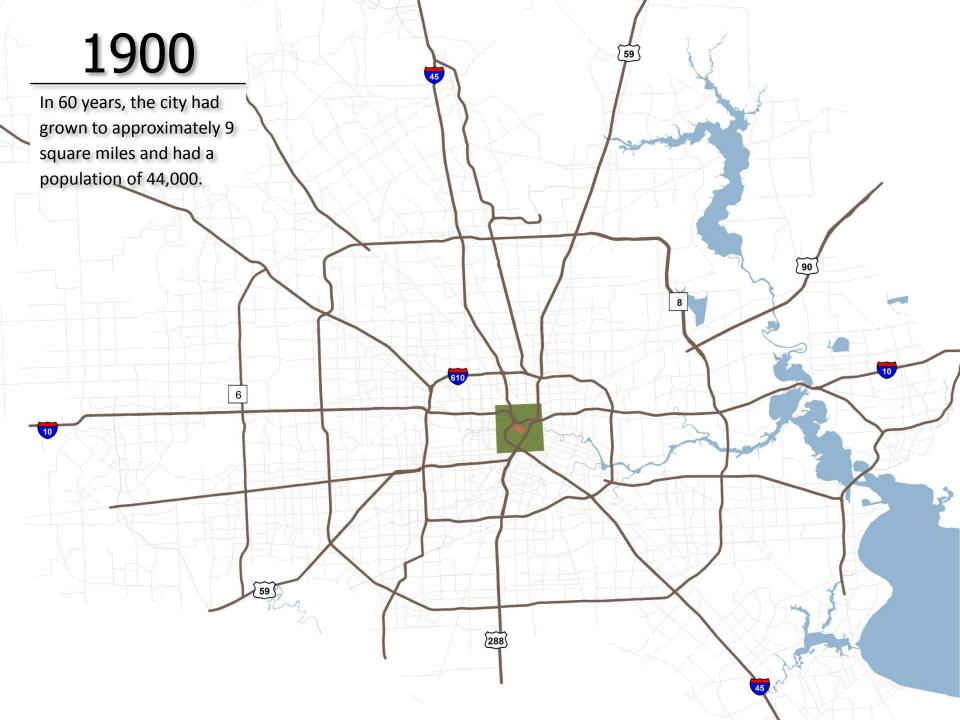


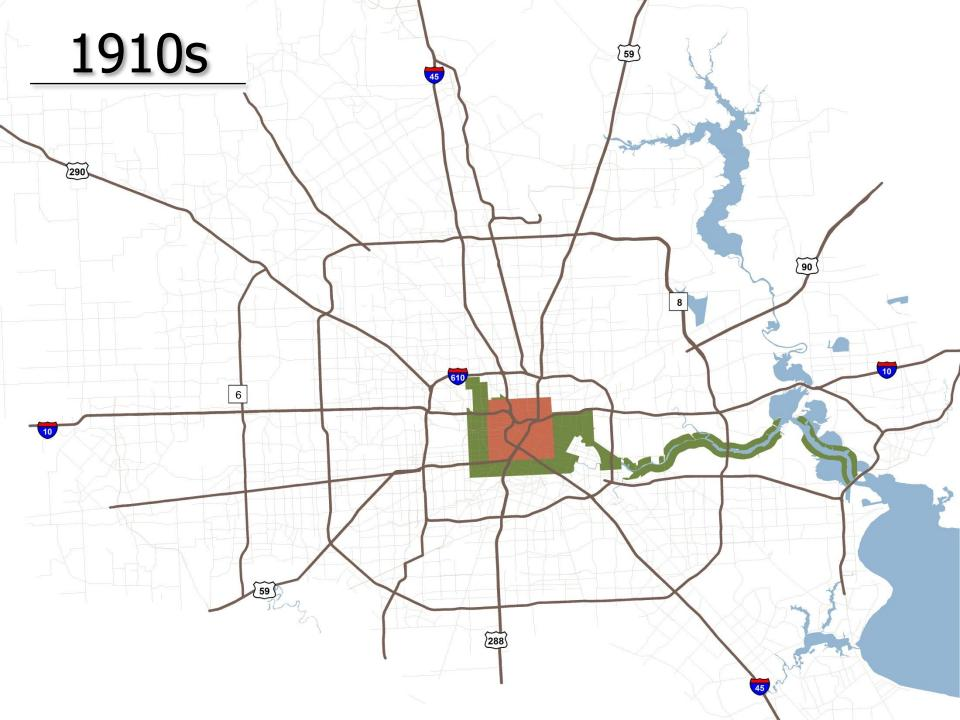


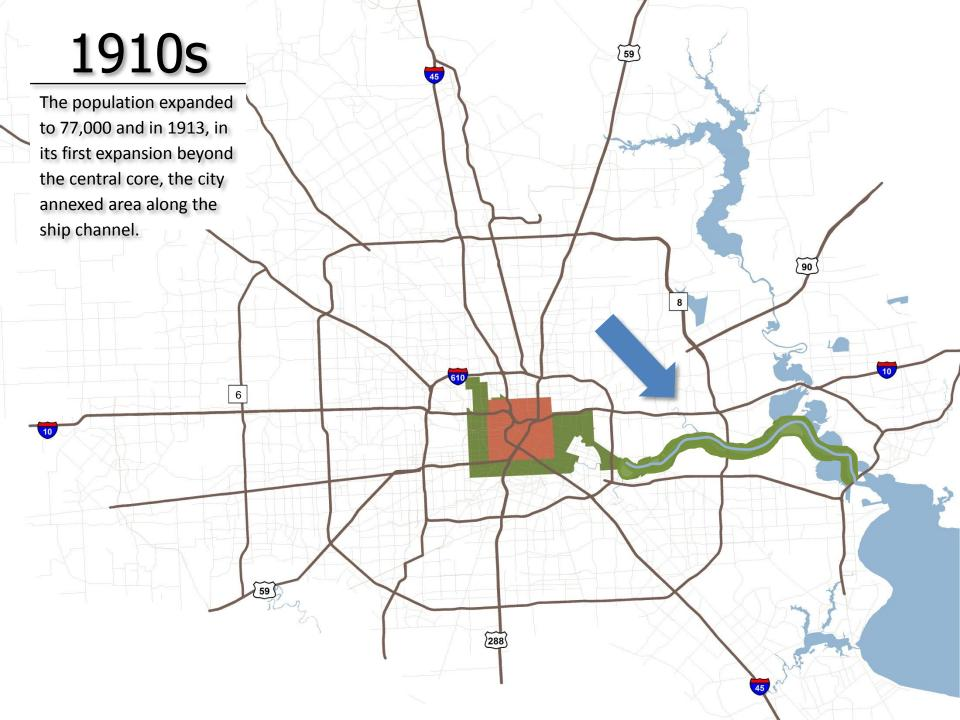


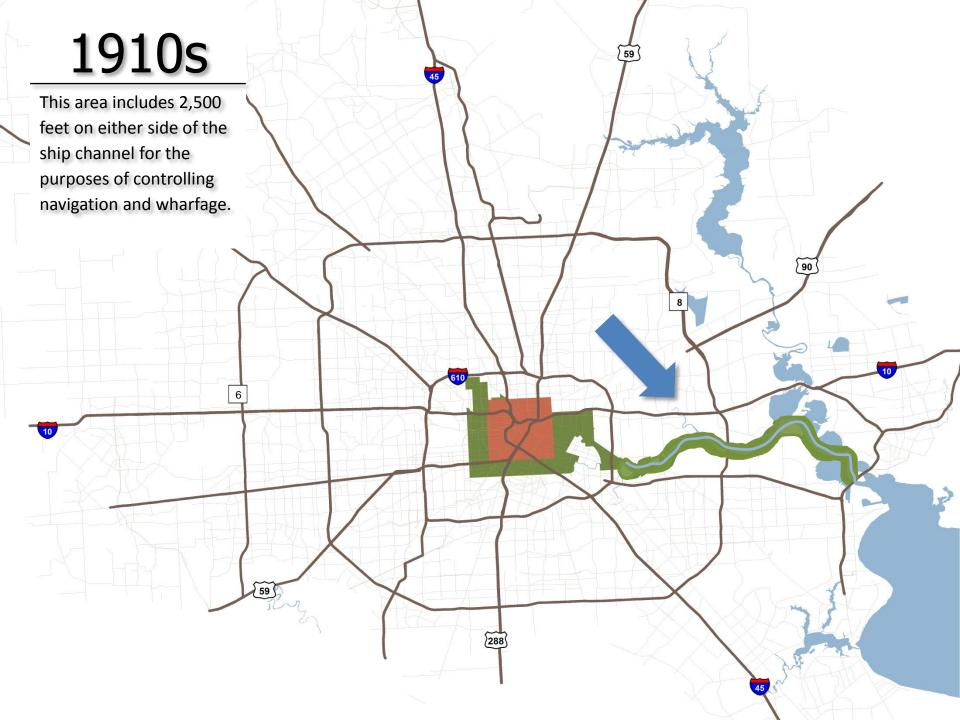


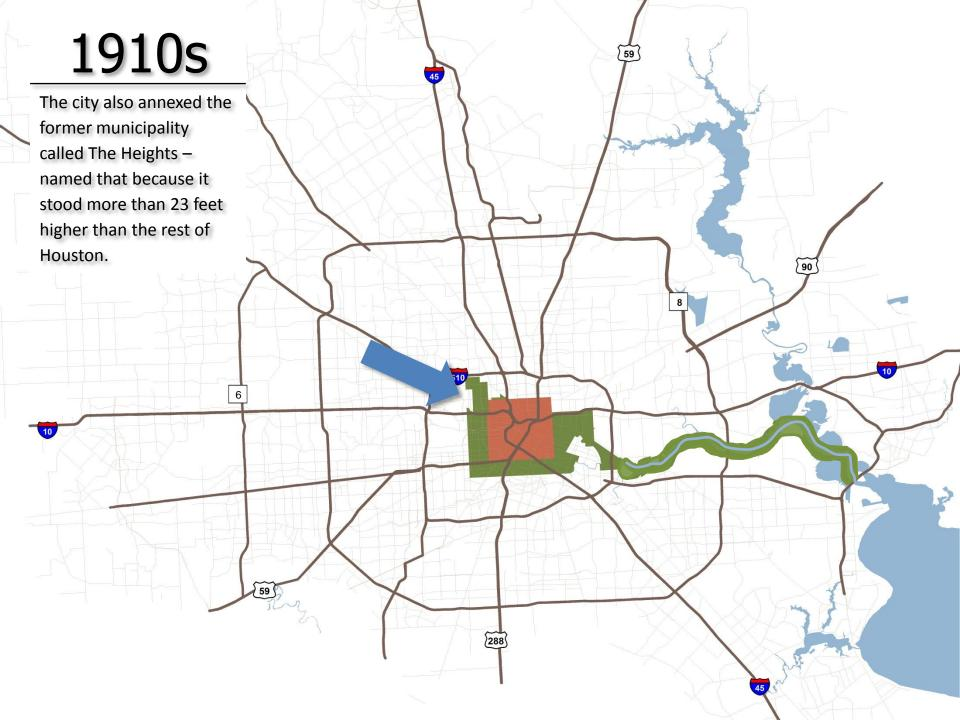


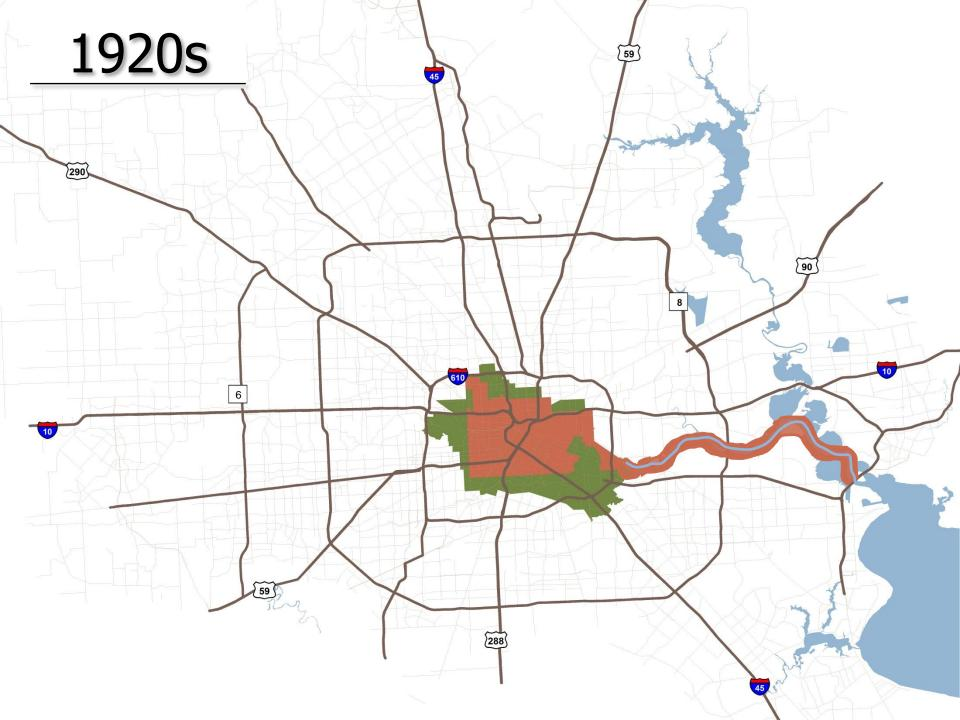


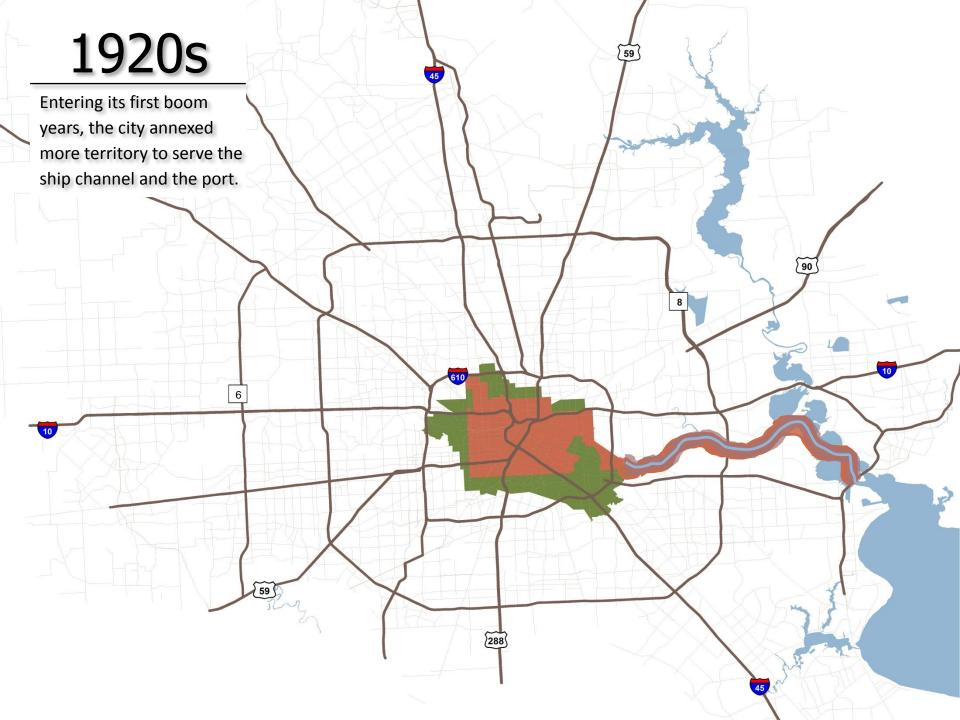


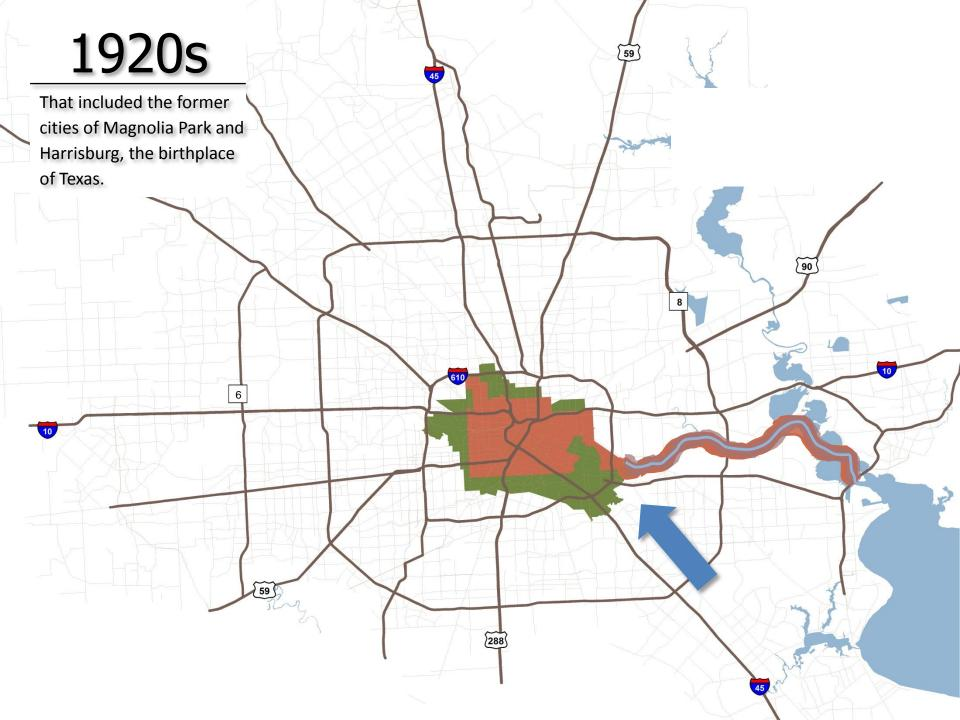


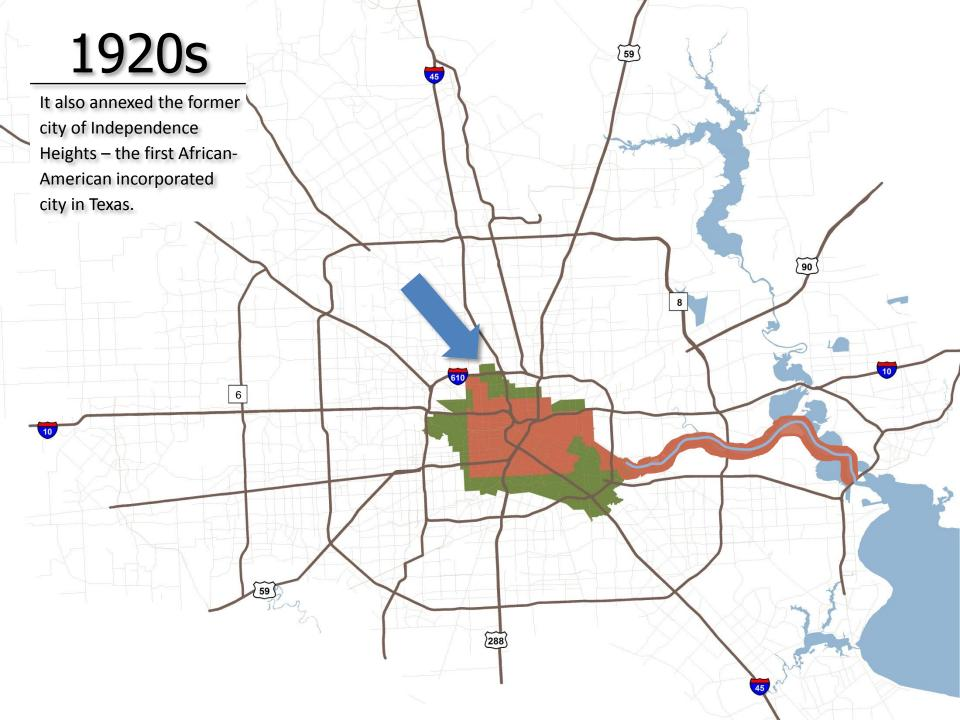


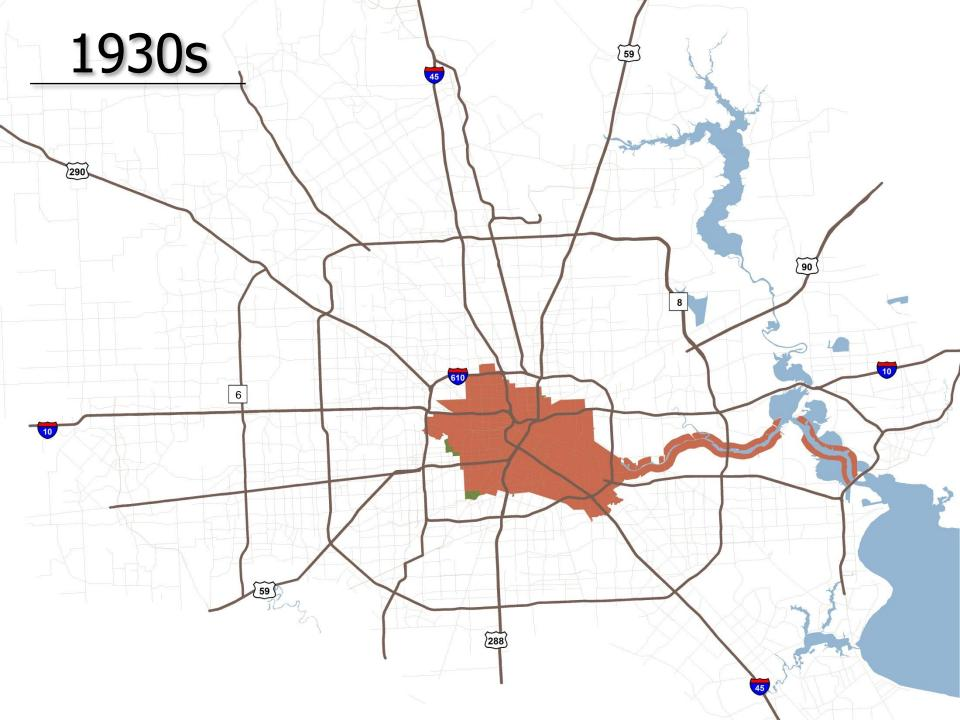


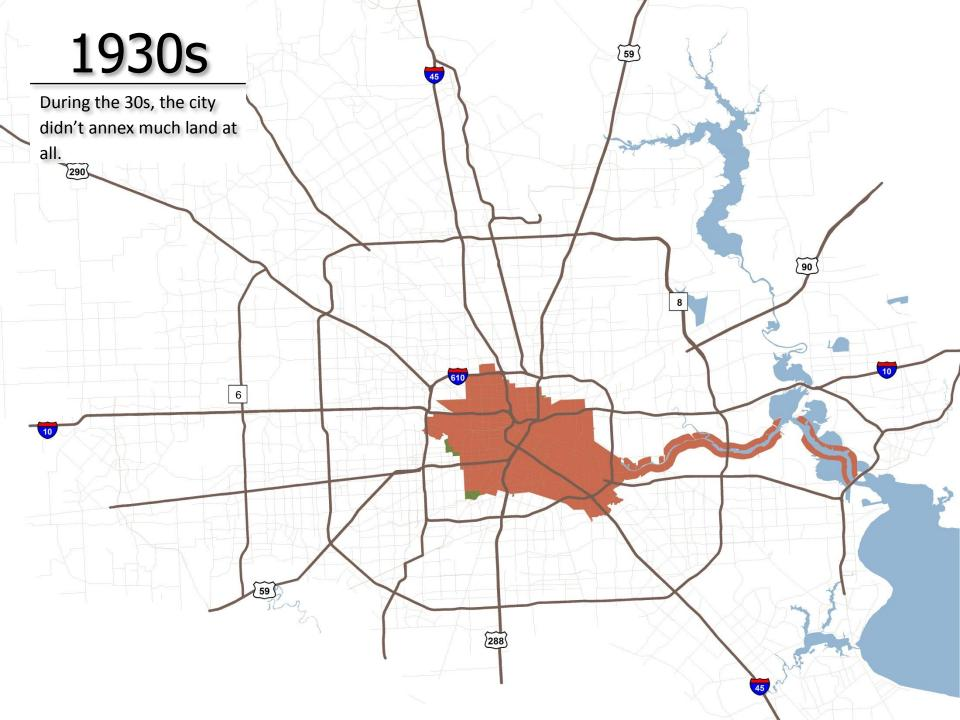


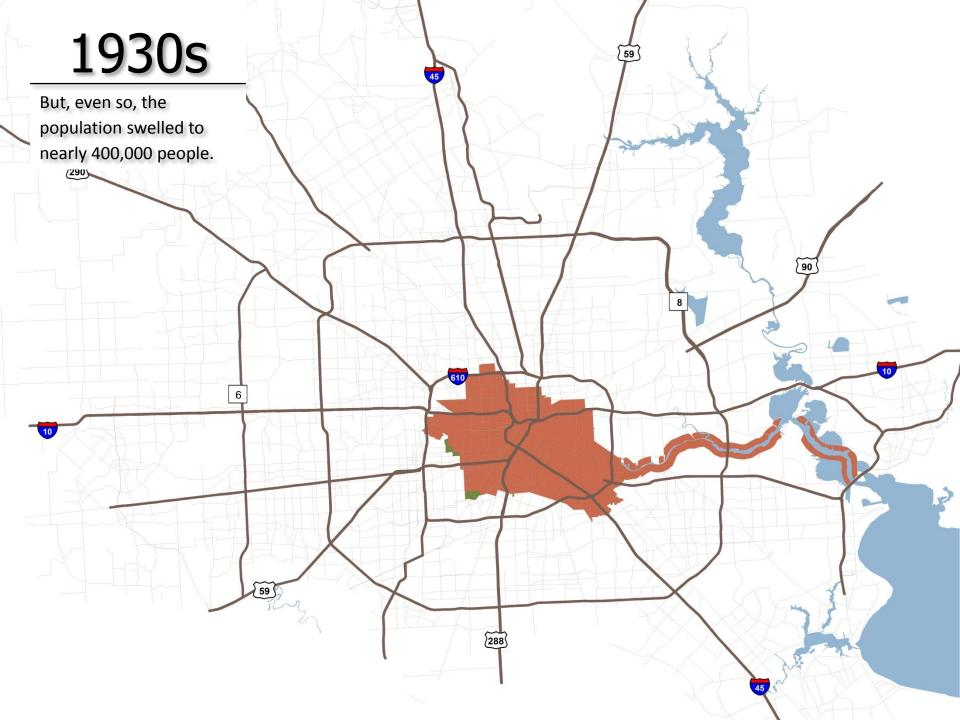


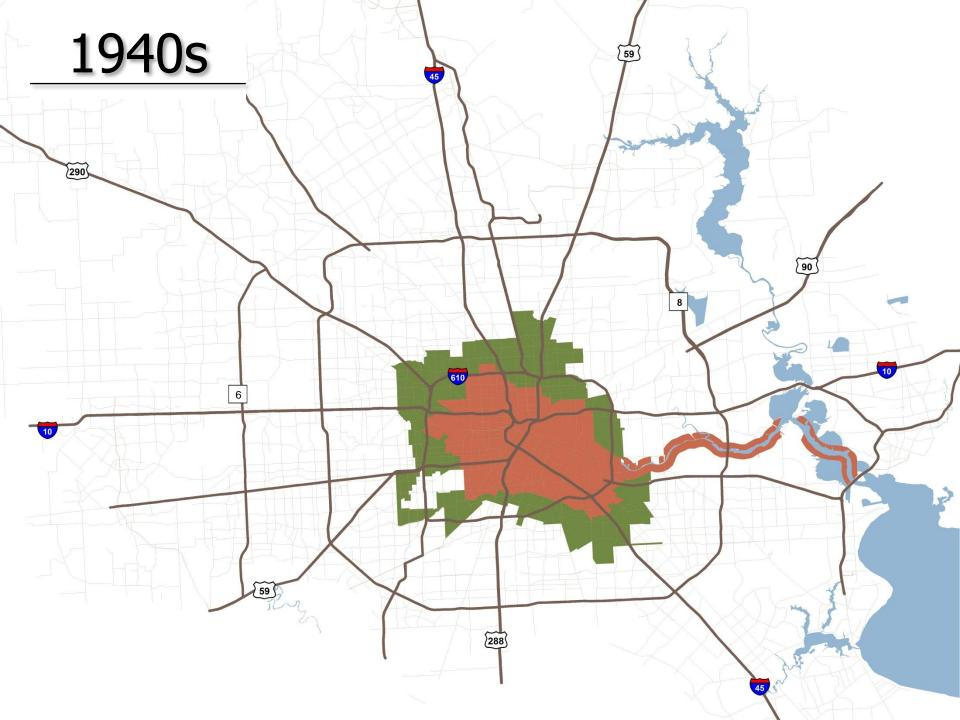


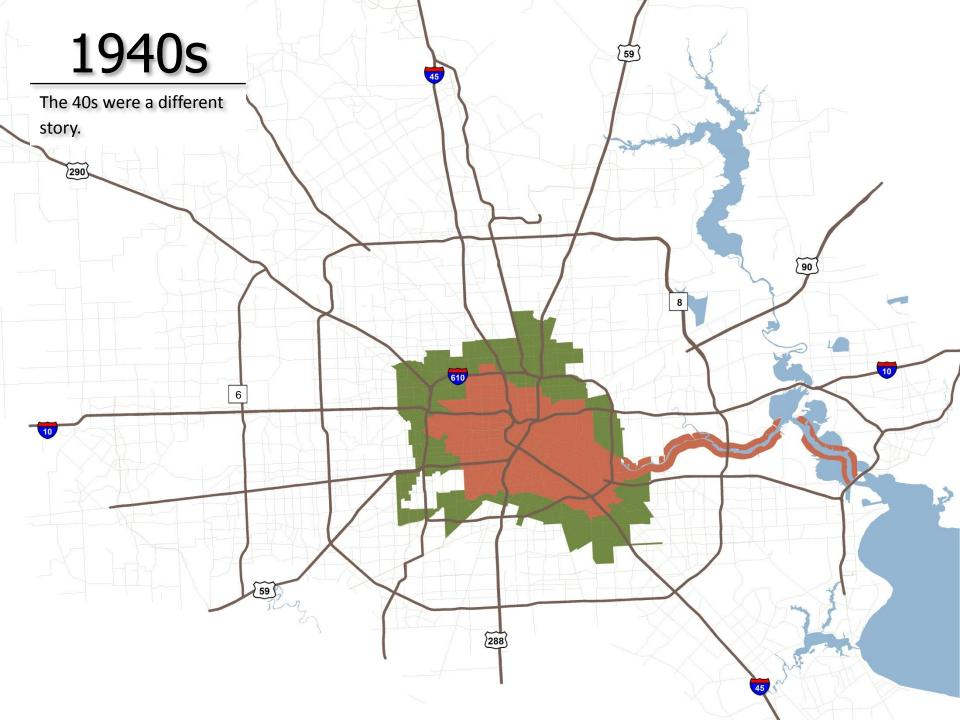


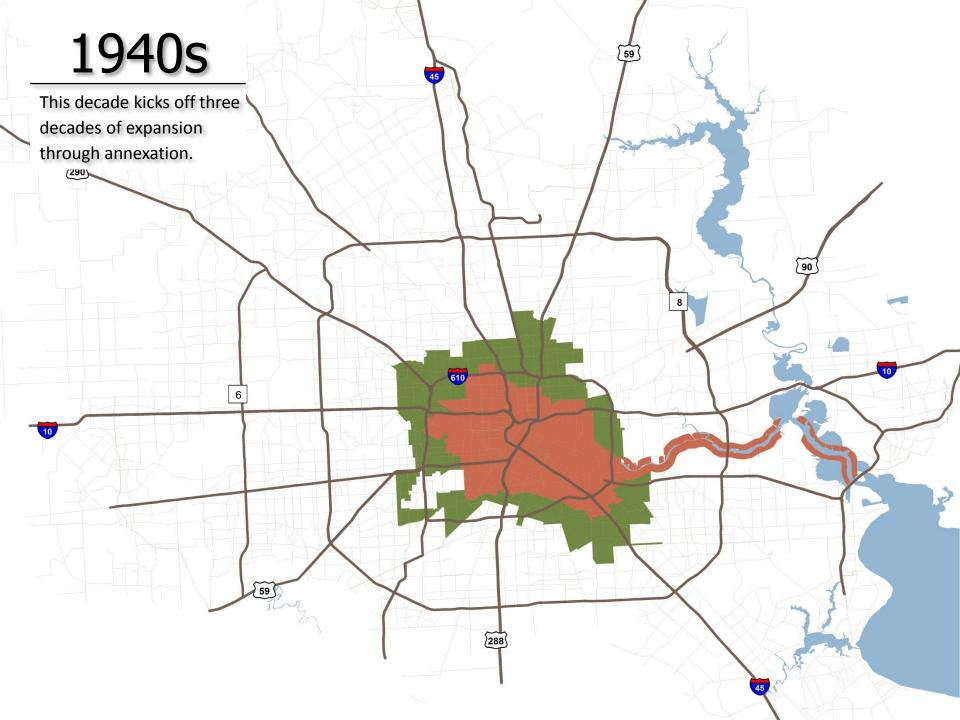


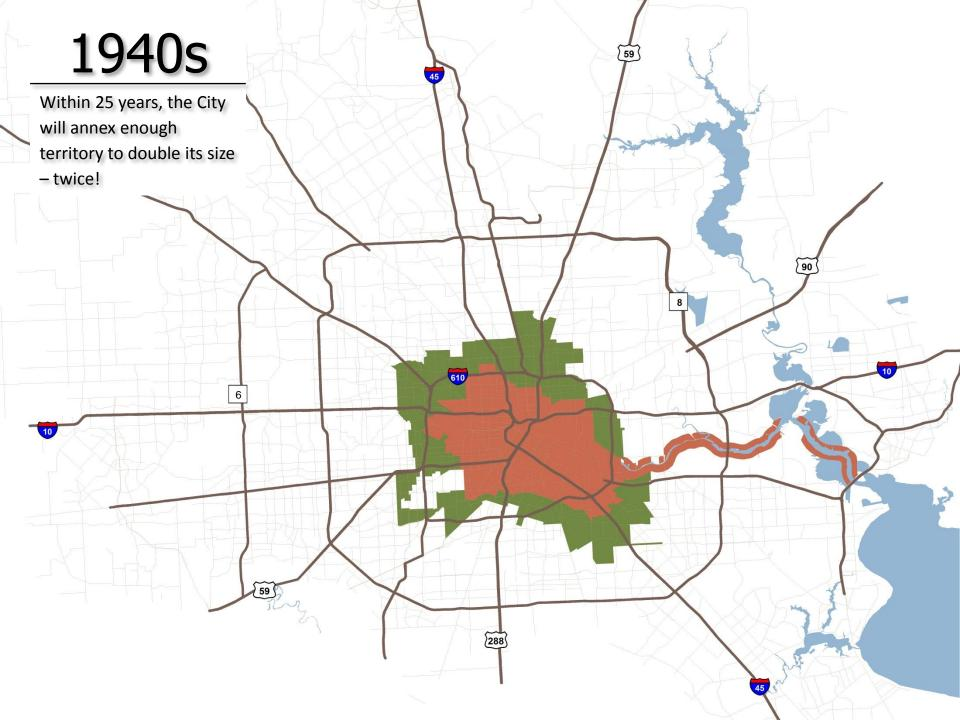


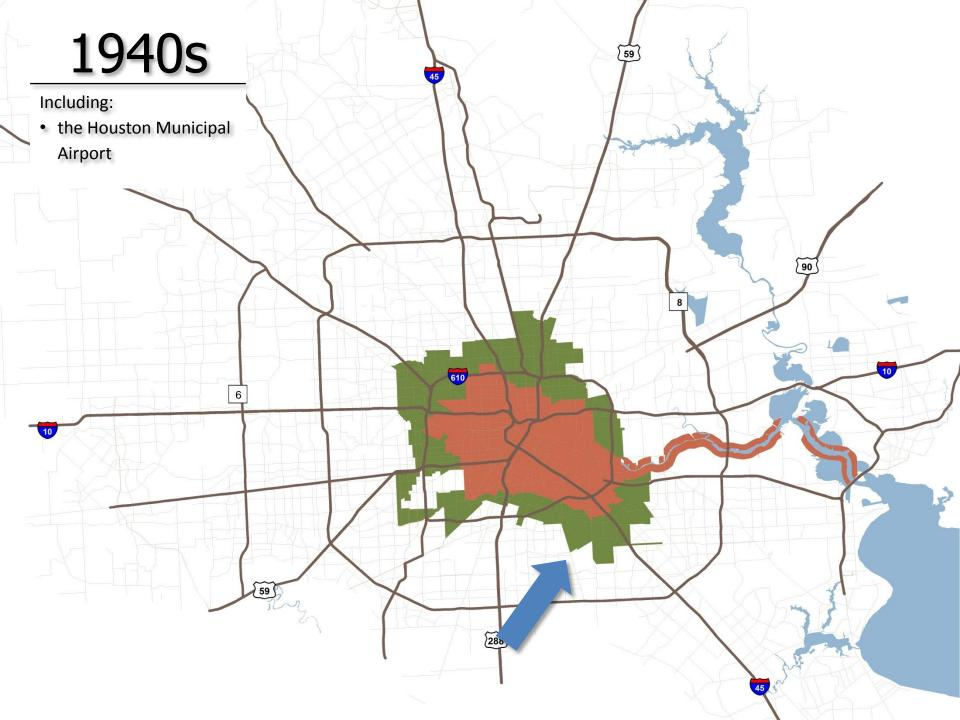


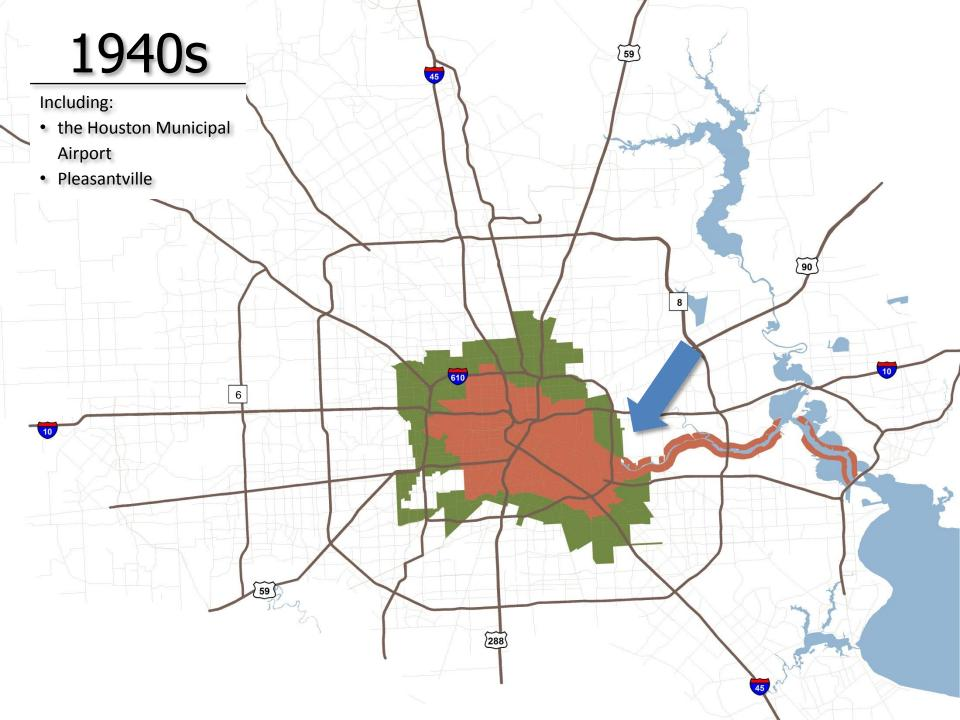


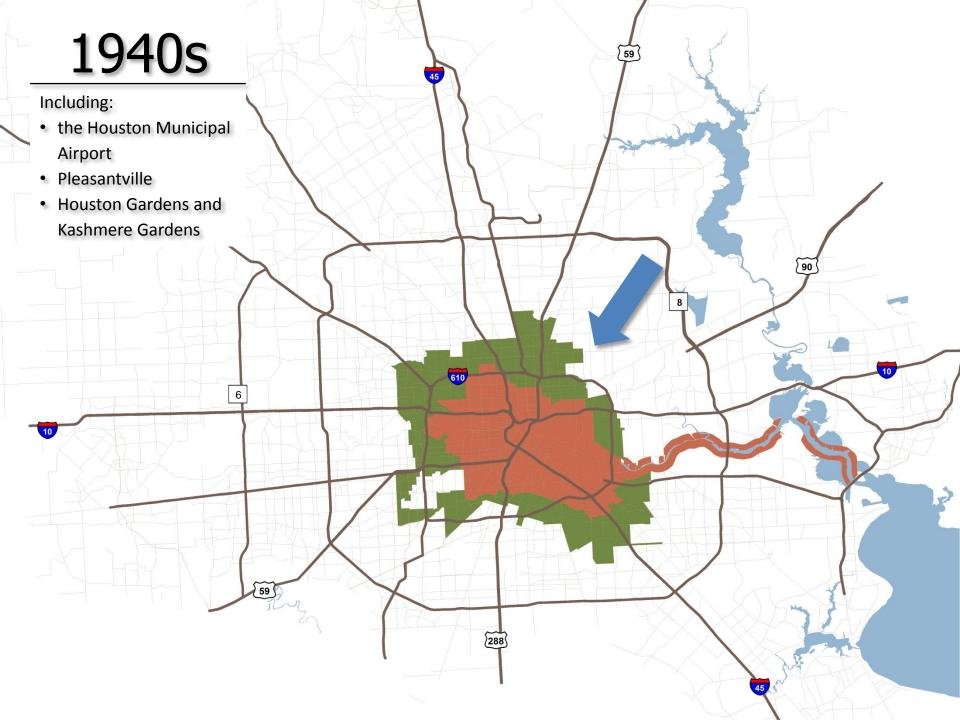












1940s

59

8

90

45

10

45

610

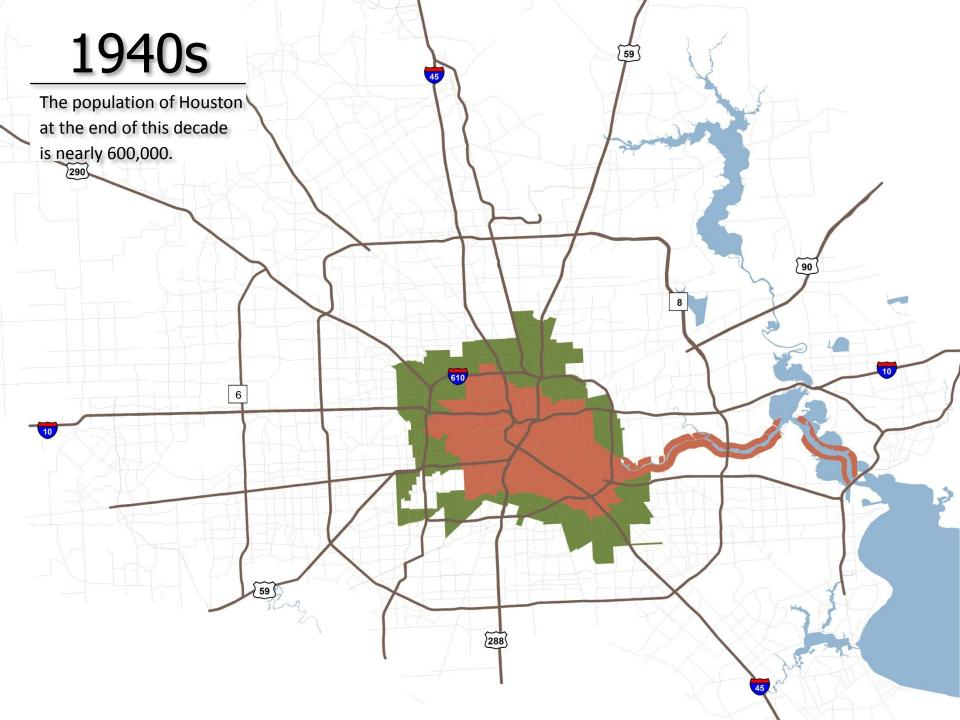
288

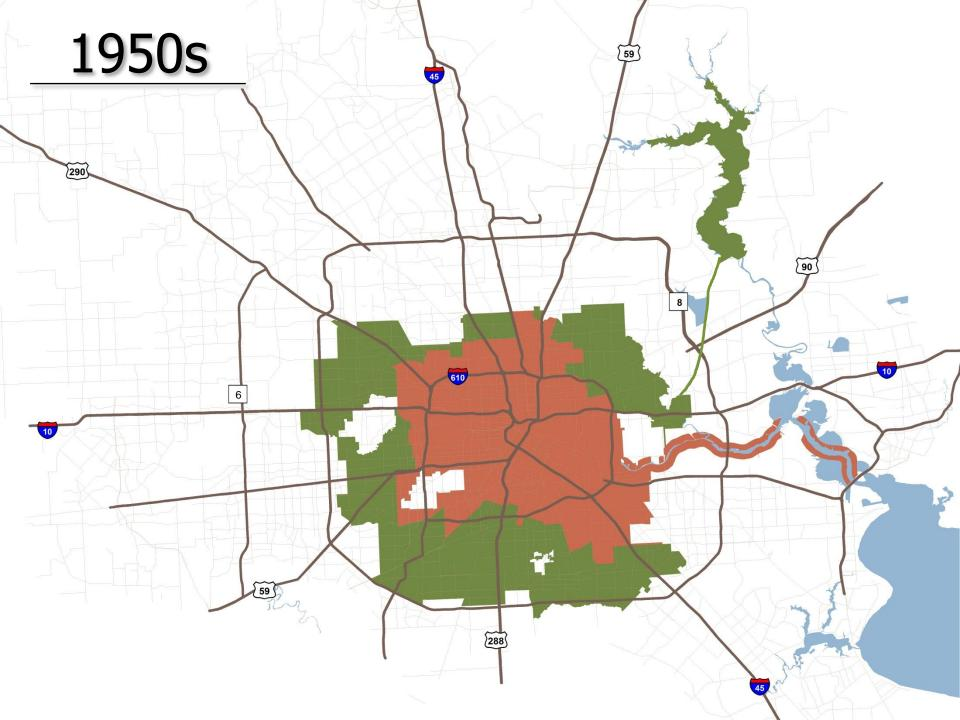
Including:

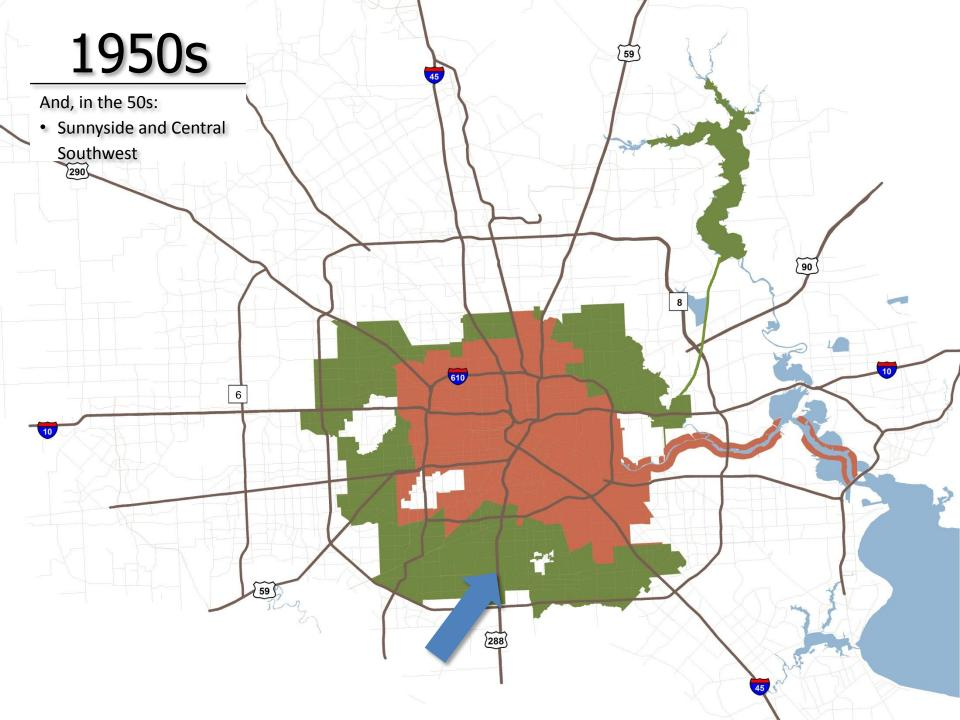
- the Houston Municipal Airport
- Pleasantville
- Houston Gardens and Kashmere Gardens
- Oak Forest and eastern Spring Branch.

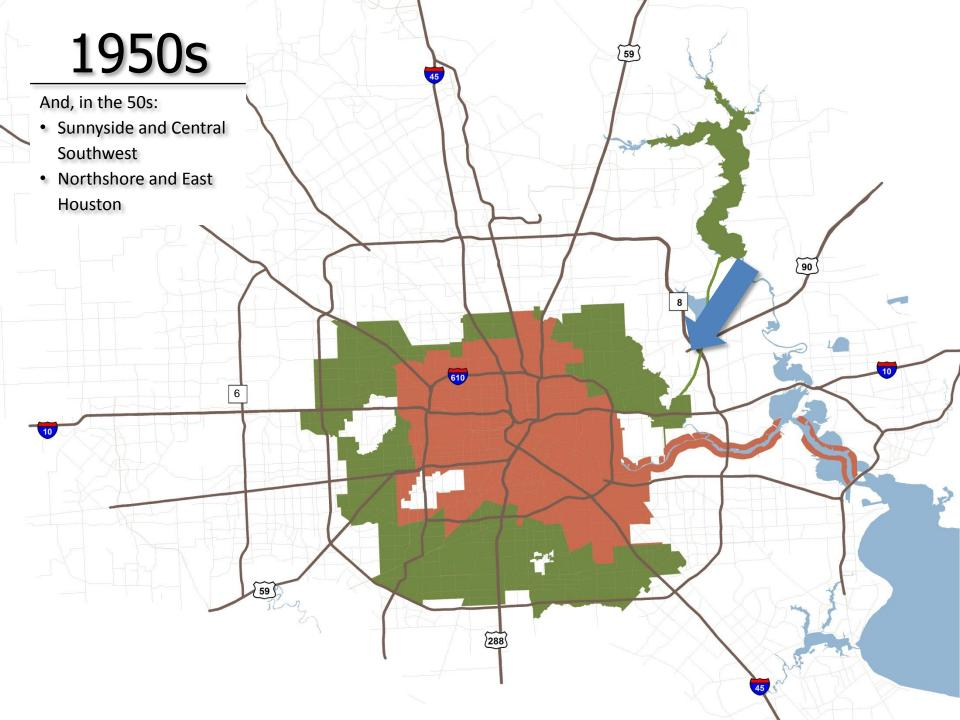
6

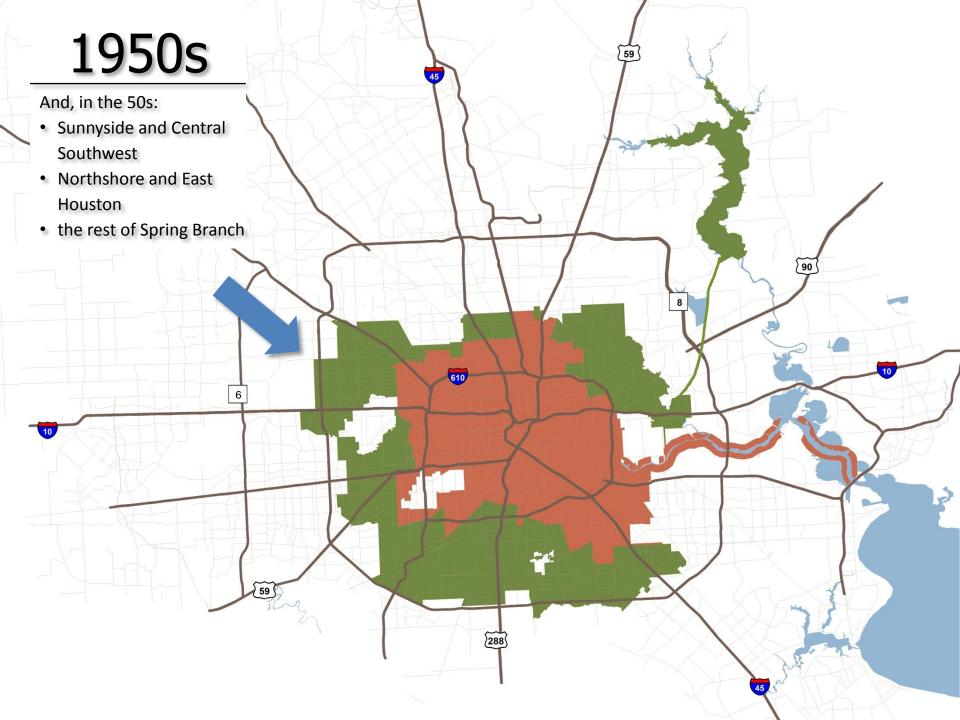
59

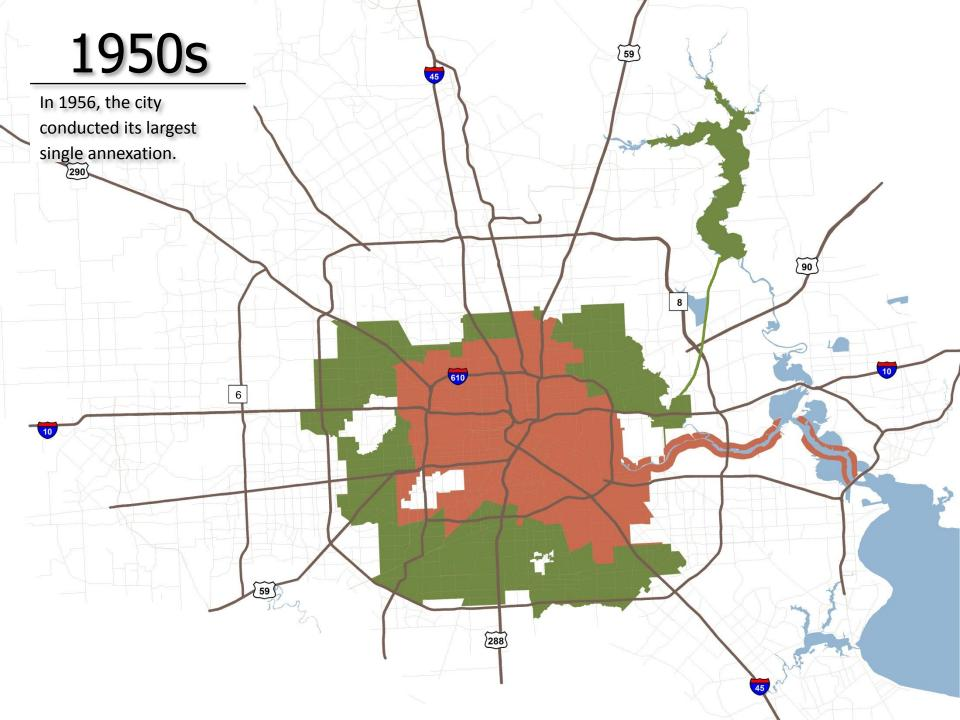


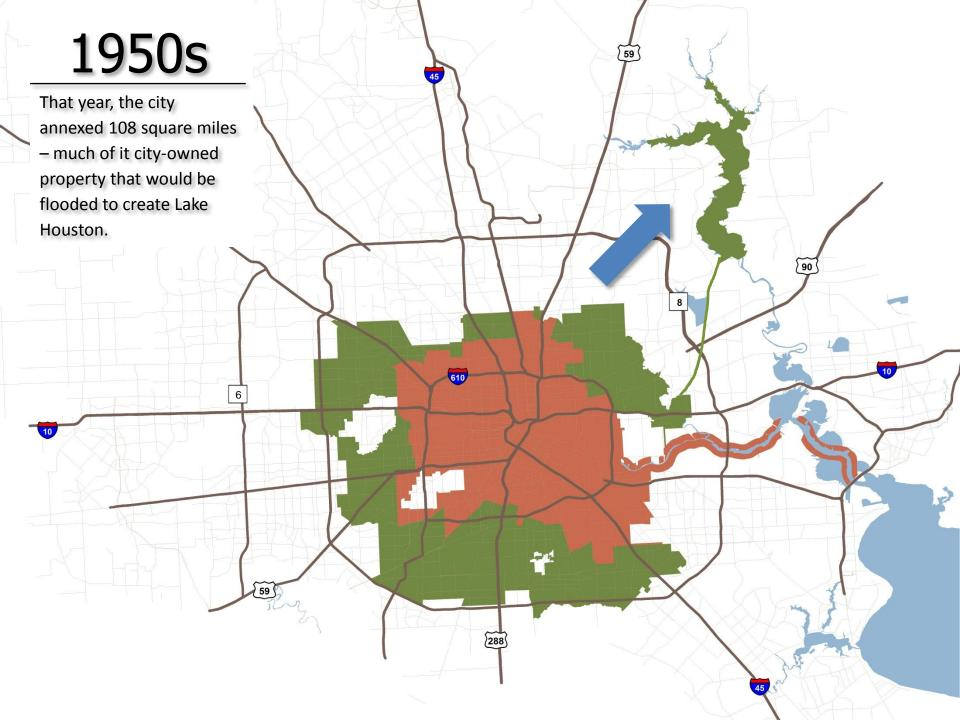


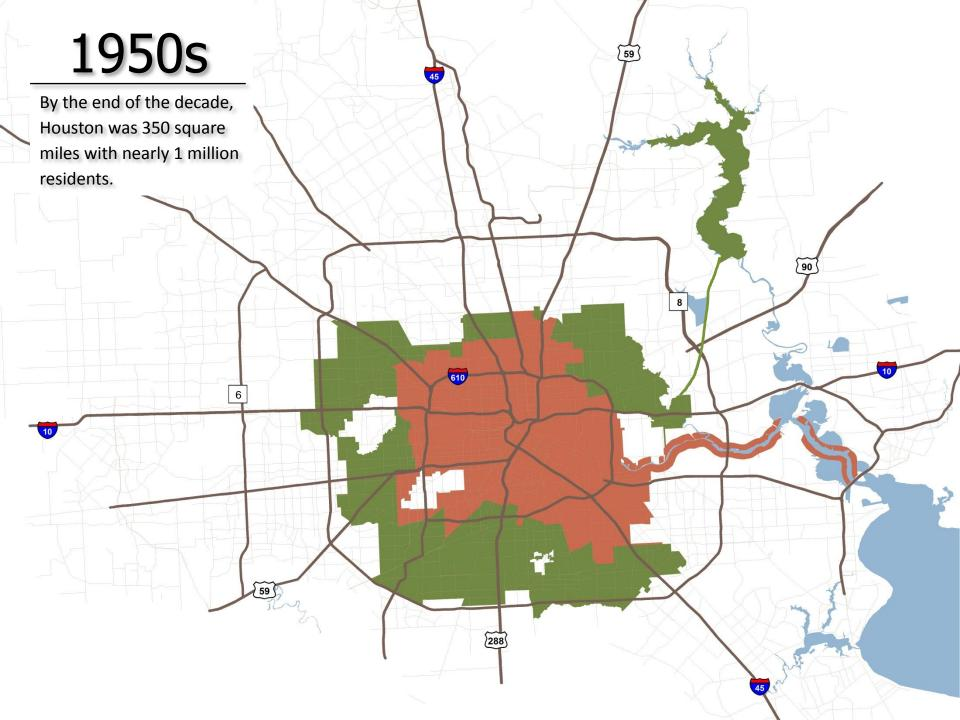


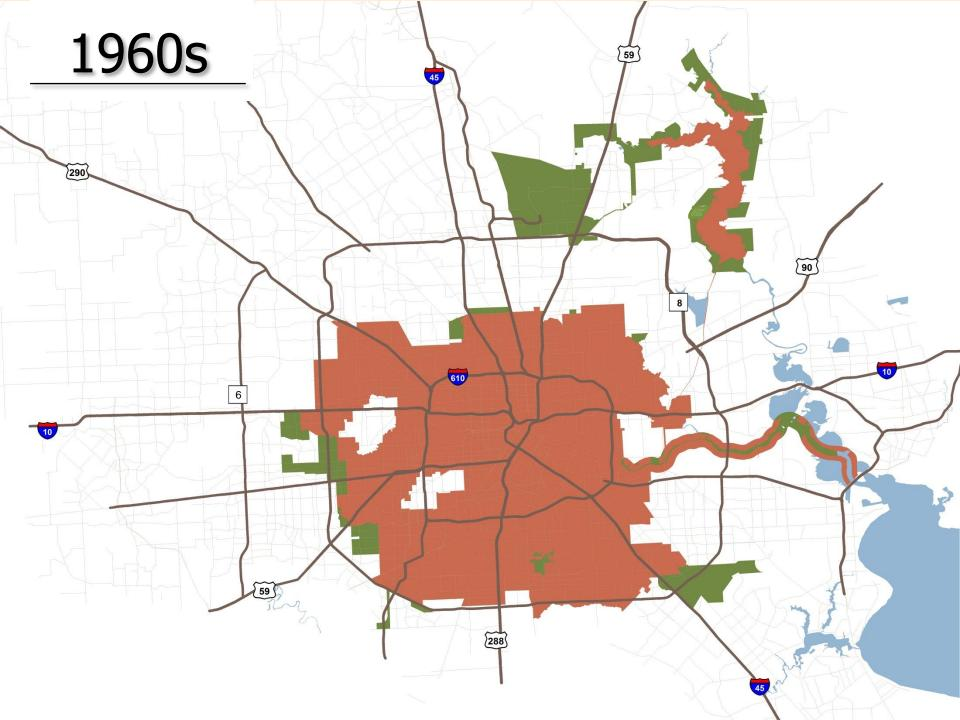


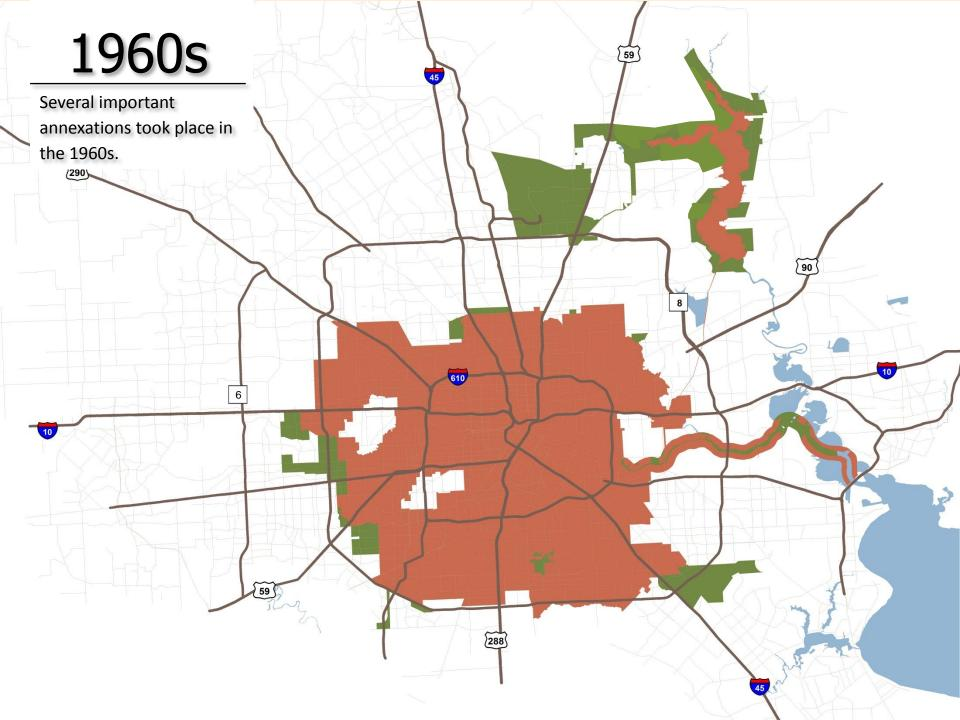


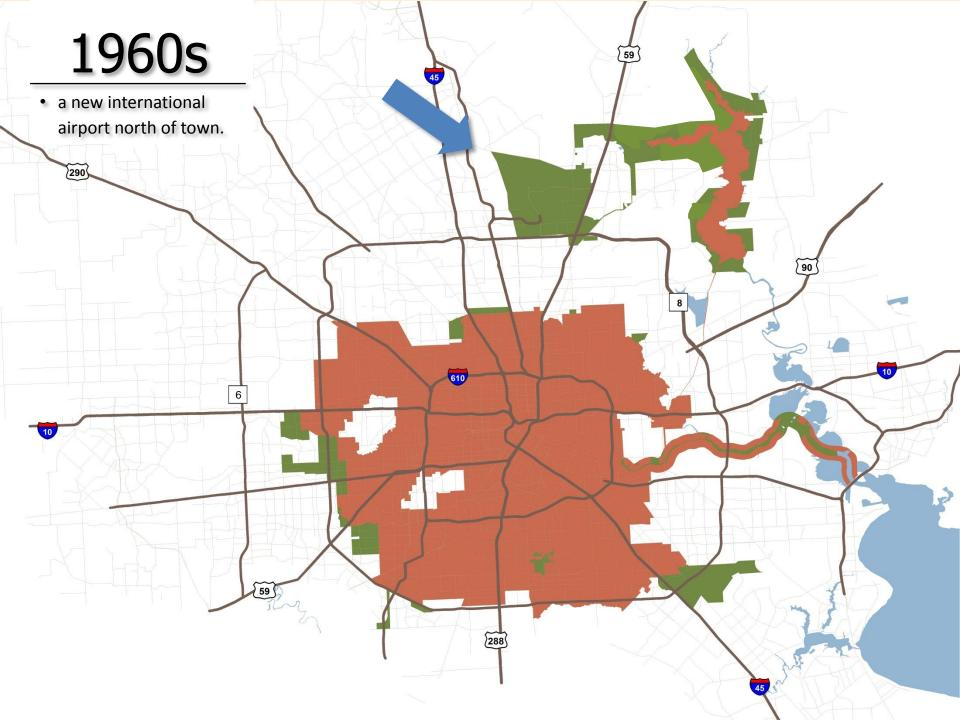


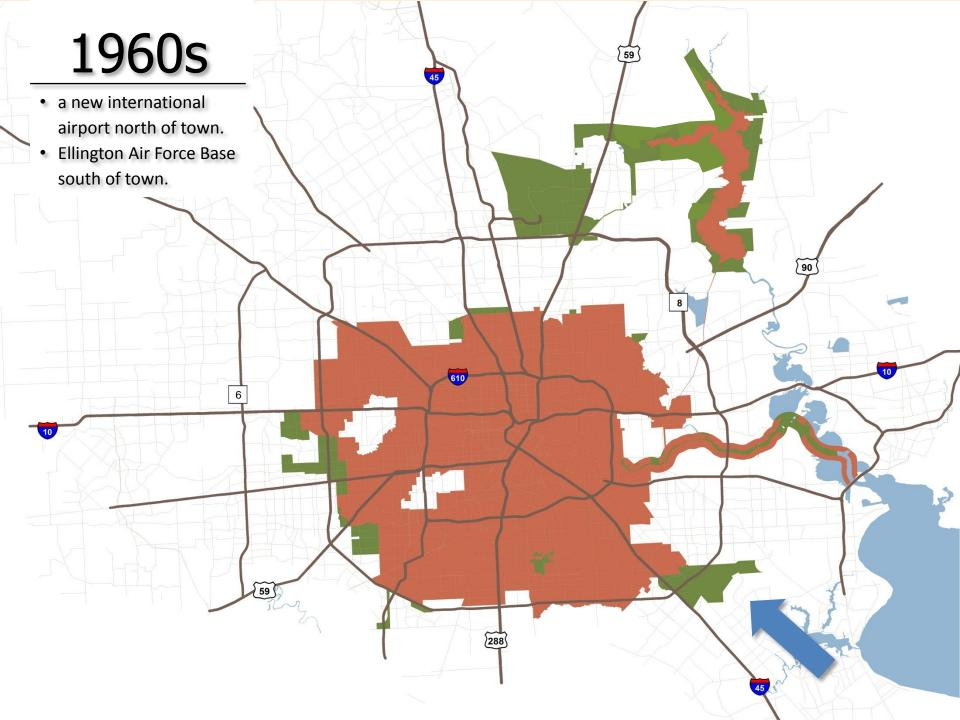












1960s

59

610

288

8

90

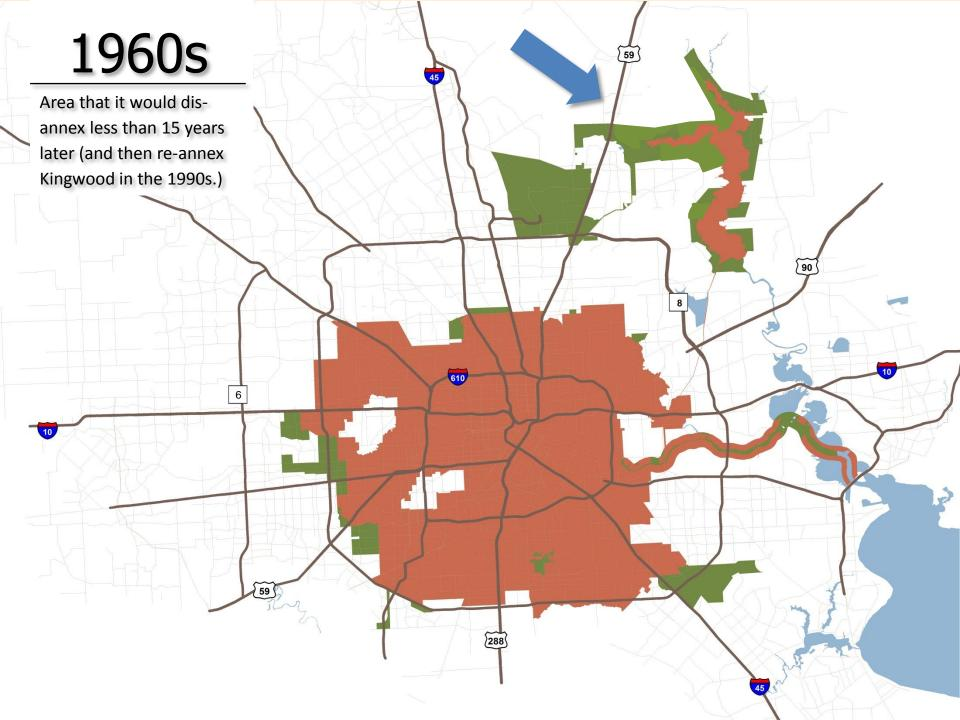
45

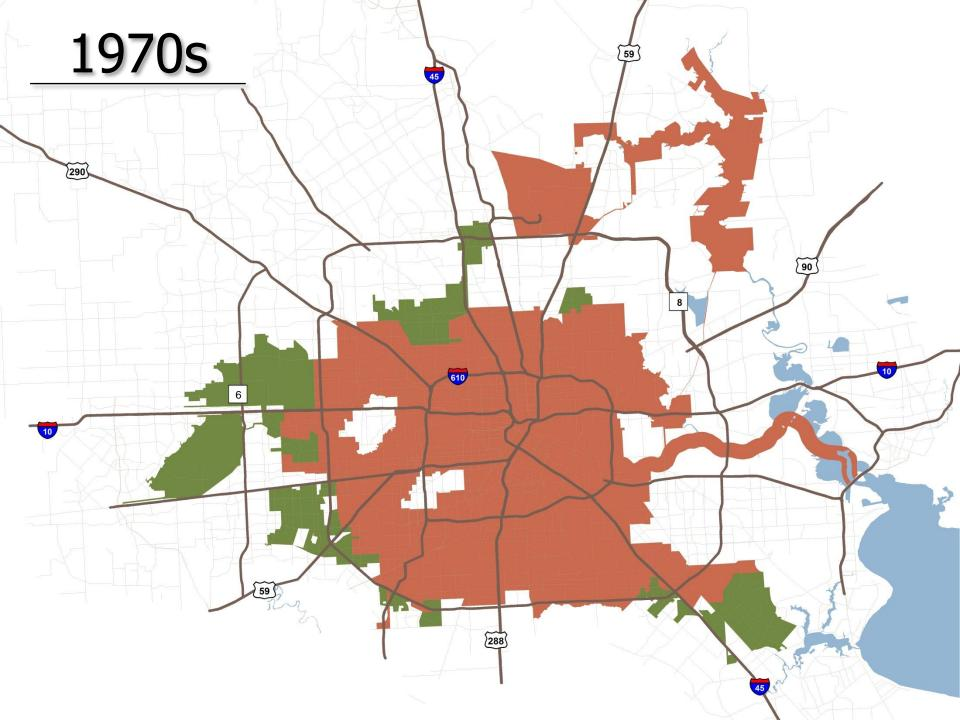
10

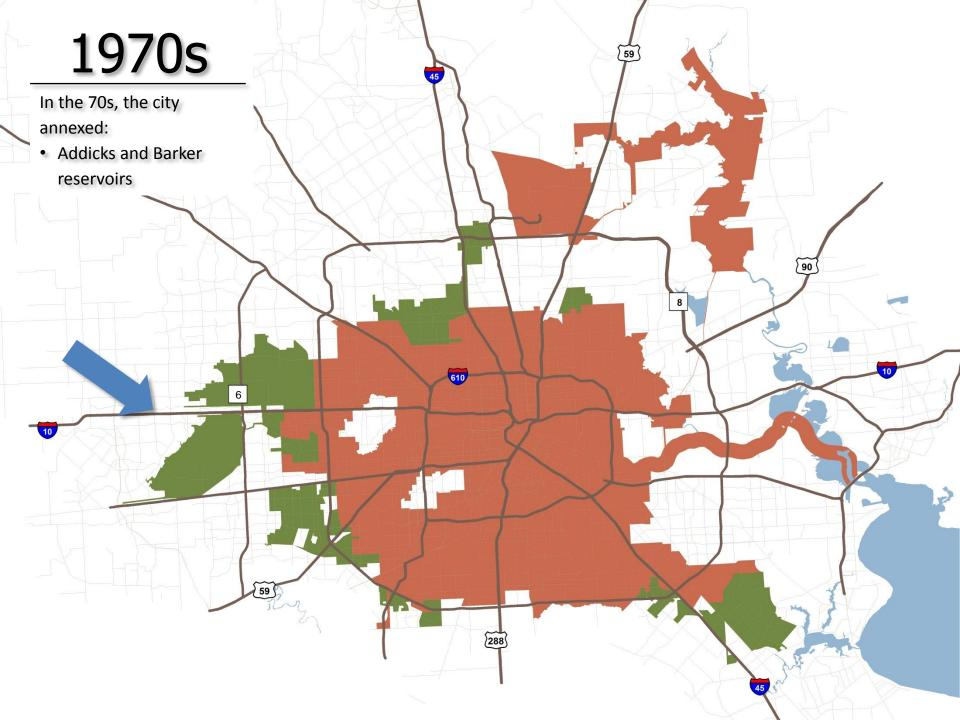
And, to protect the water supply, it annexed land around Lake Houston – including much of the new Kingwood and Atascocita developments.

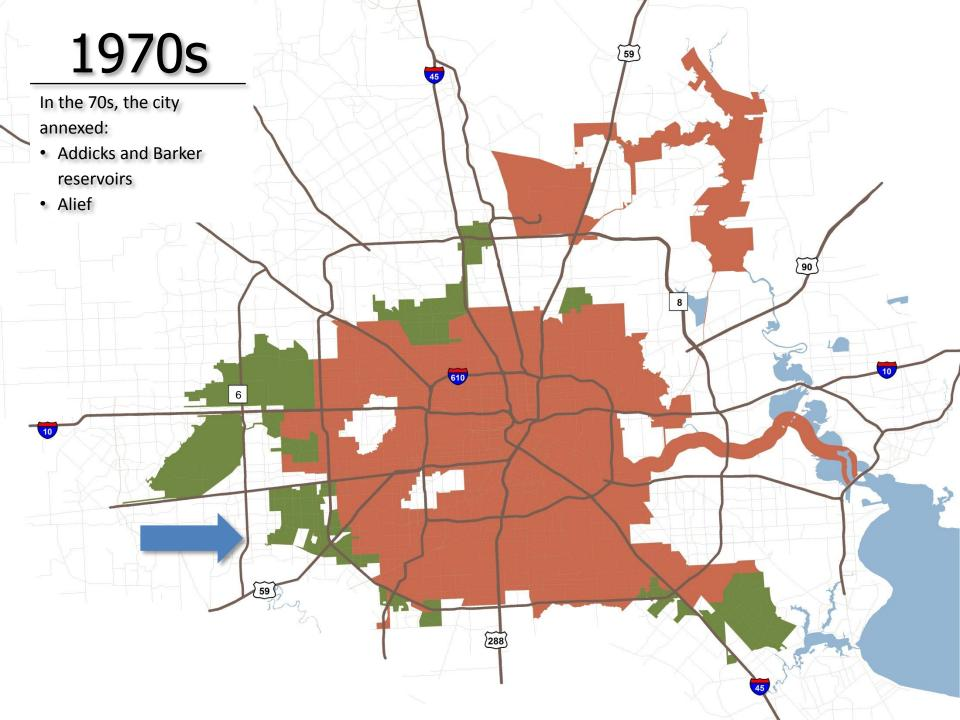
10

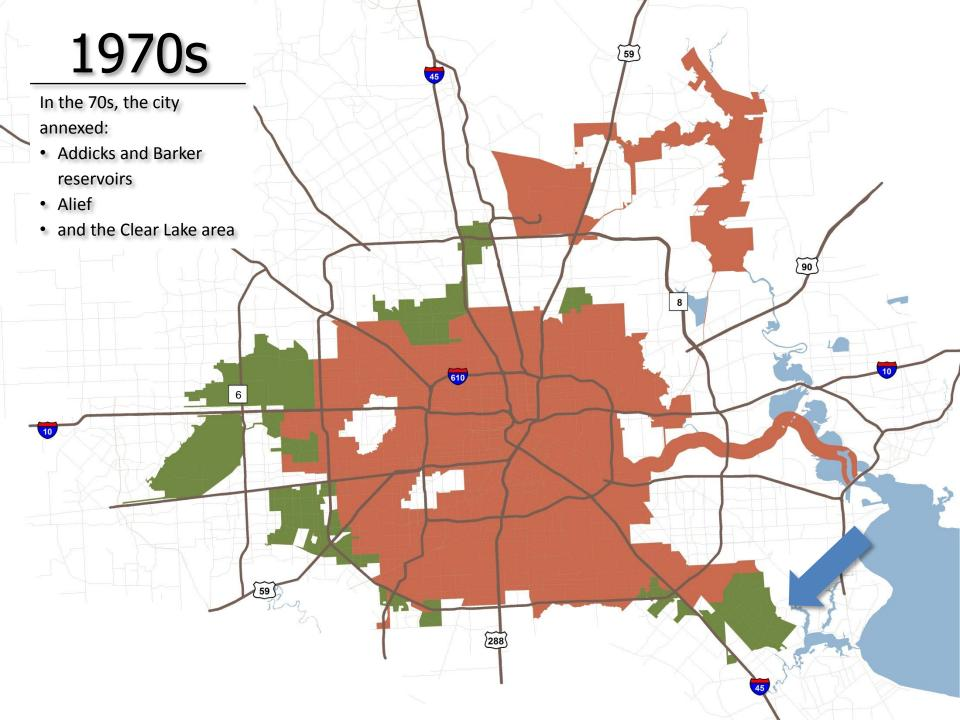
6

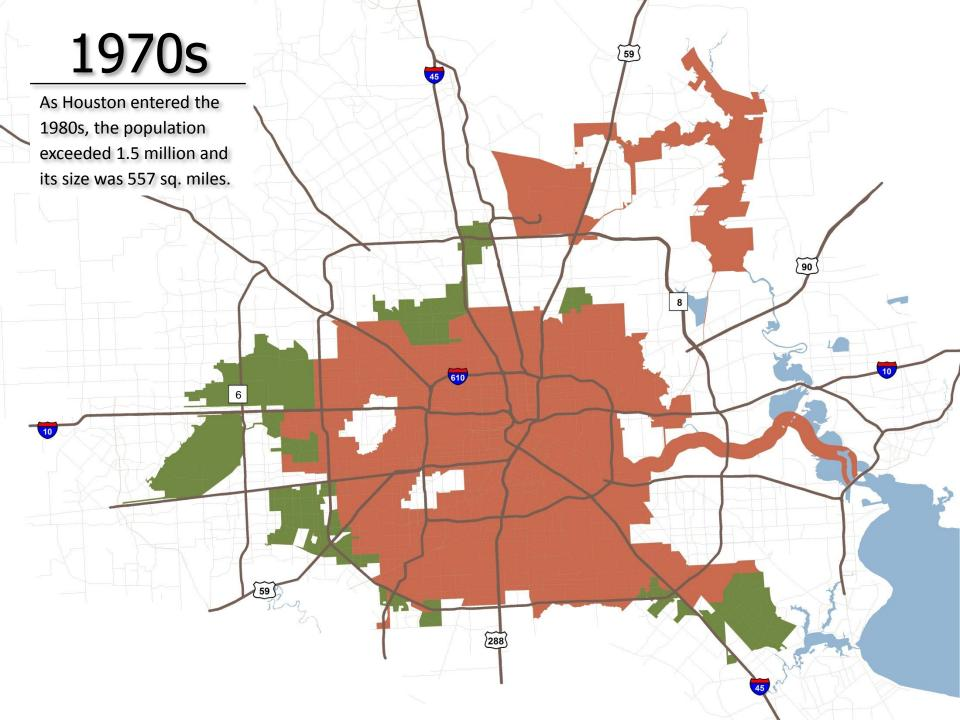


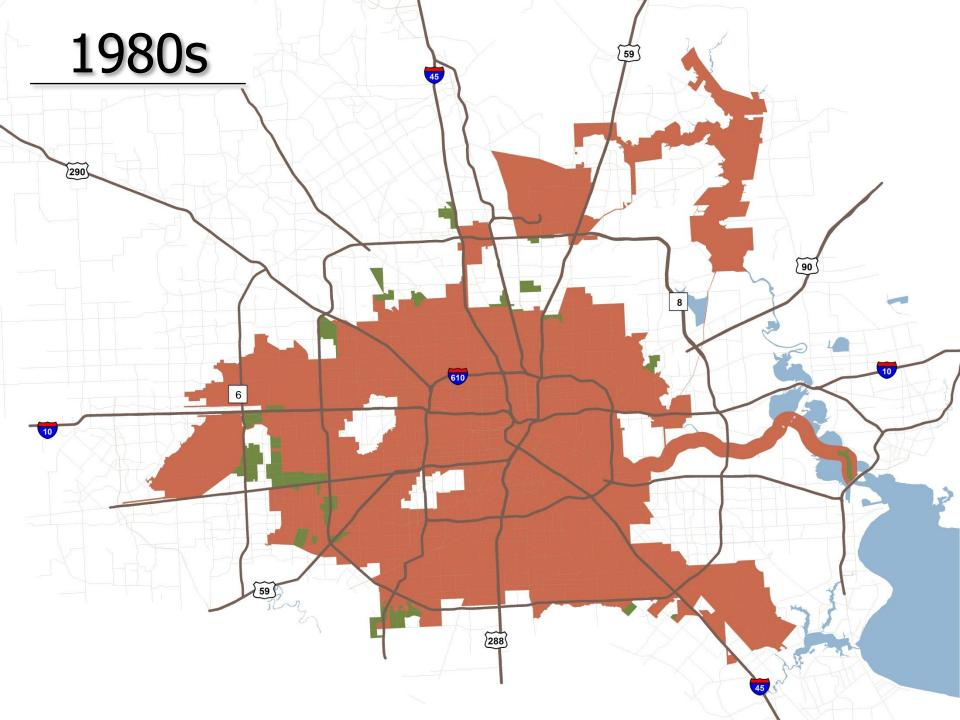


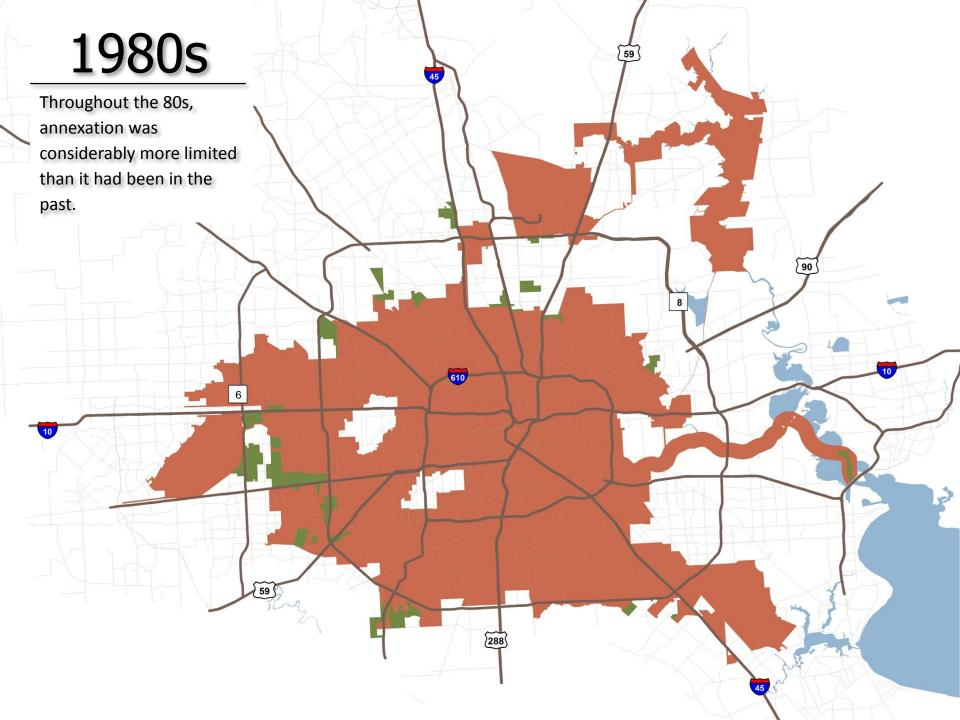


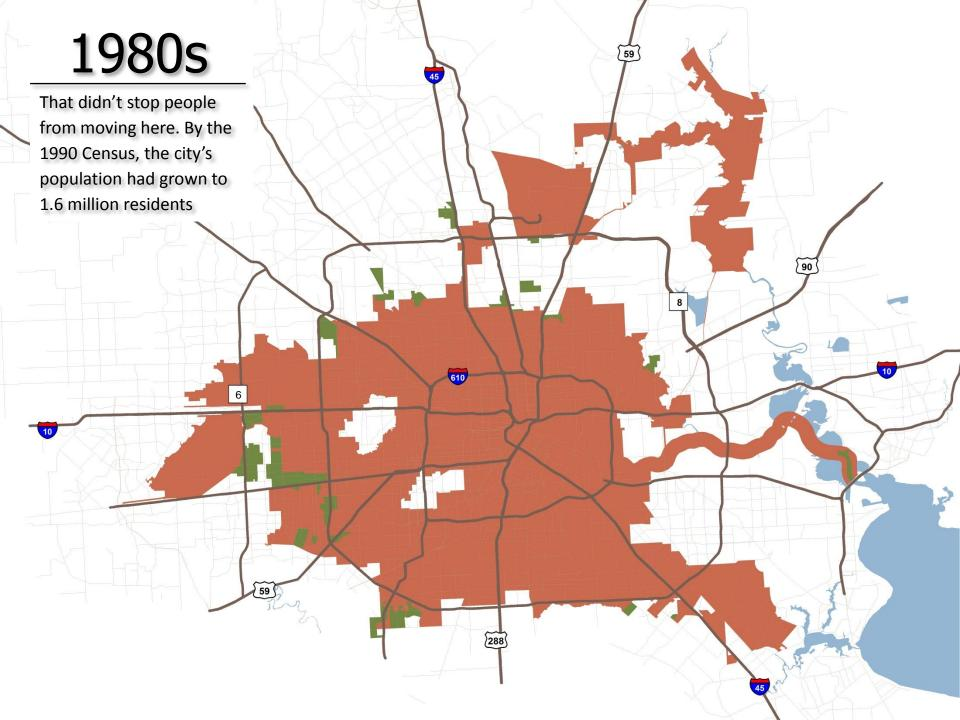


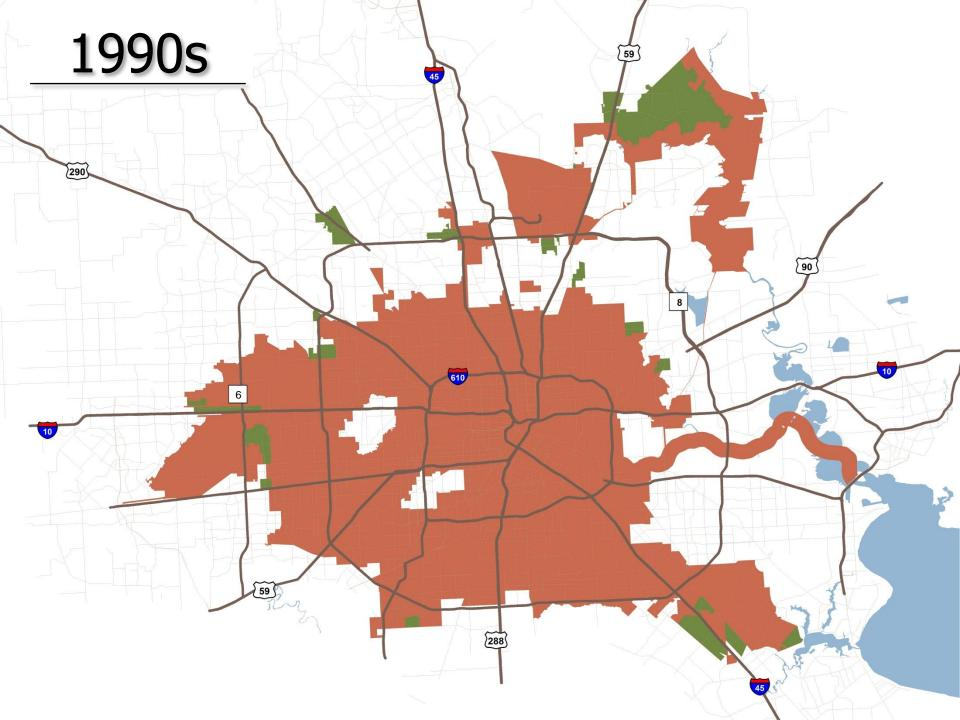


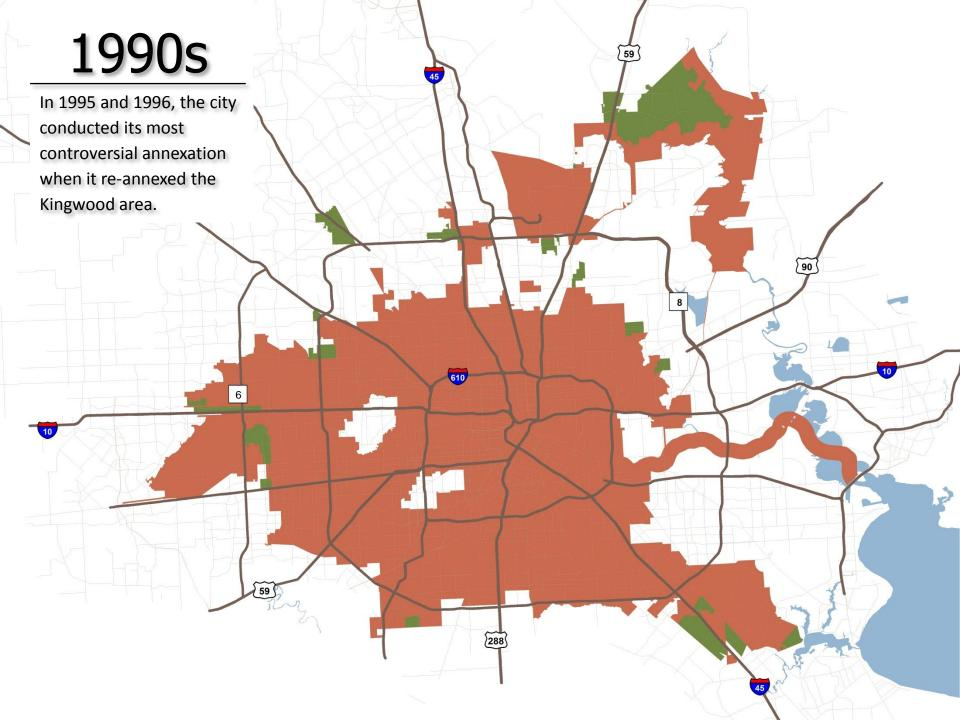


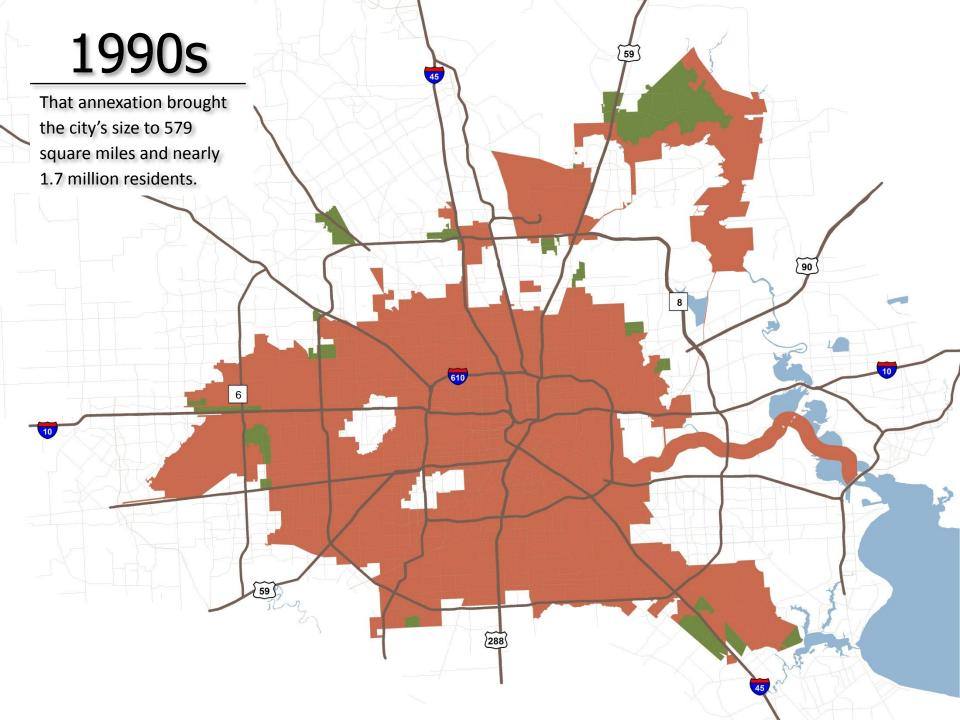


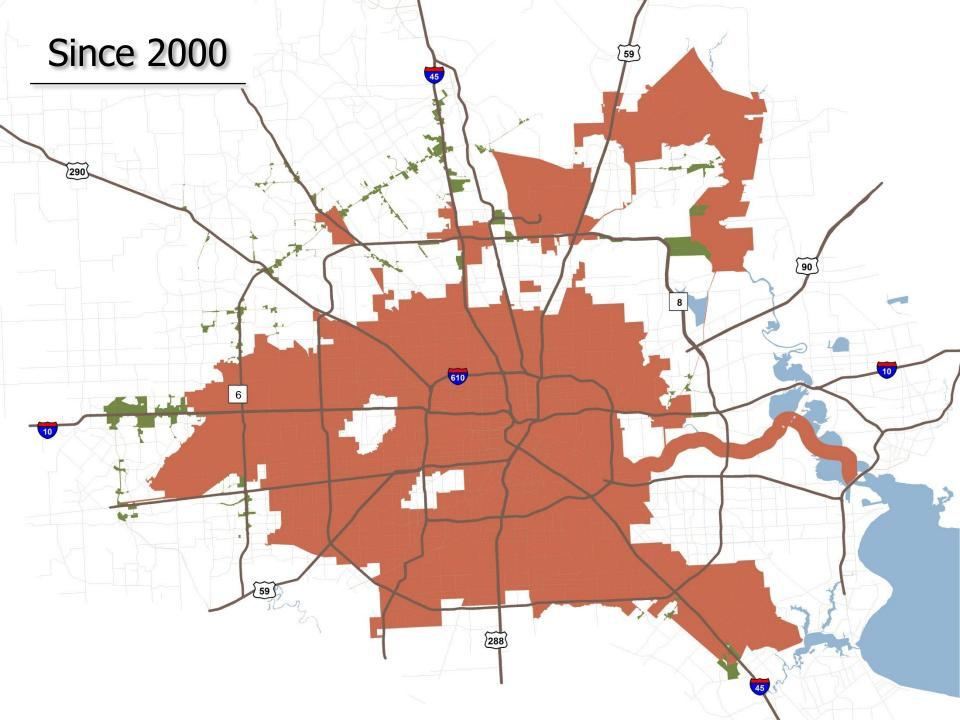












Since 2000

59

610

288

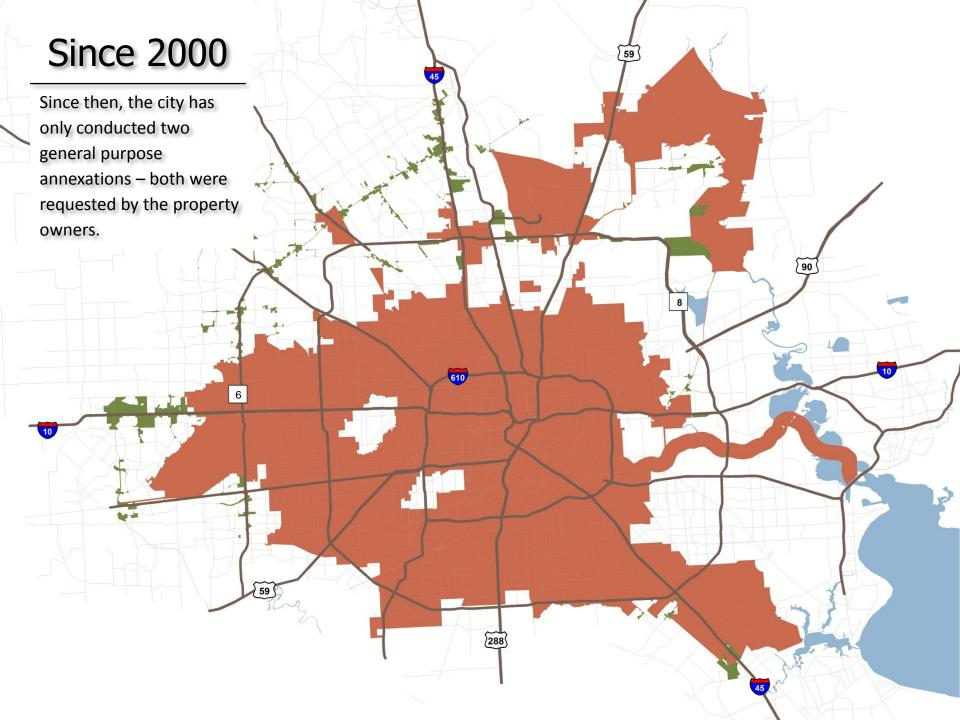
8

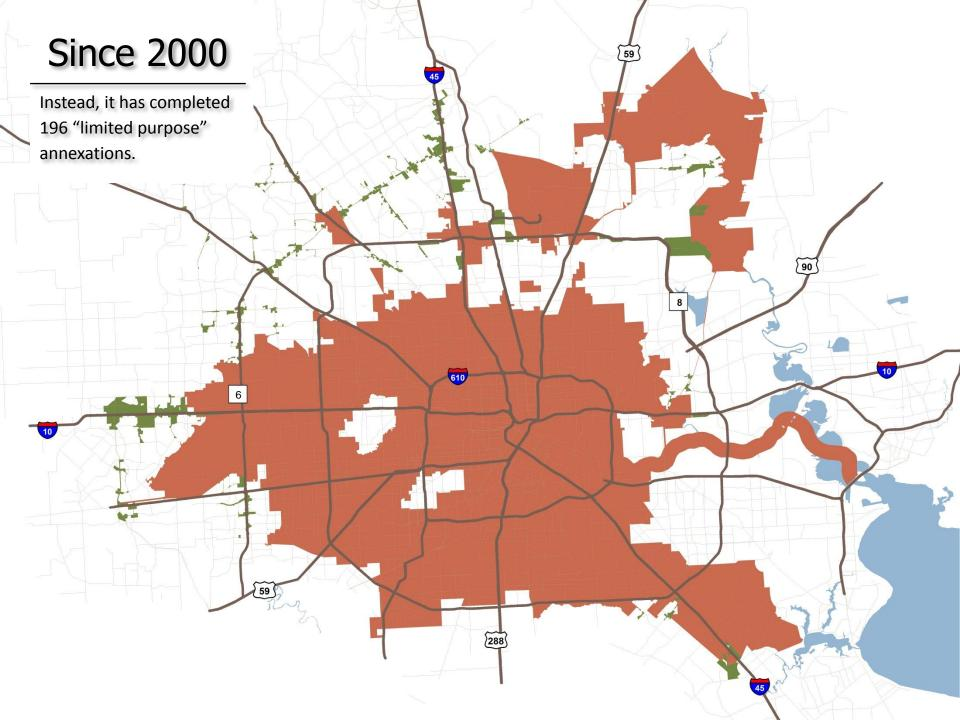
90

10

In 1999, Texas law governing annexations changed (partly as a result of the Kingwood annexation) and general purpose annexation became more difficult.

6





Since 2000

59

610

288

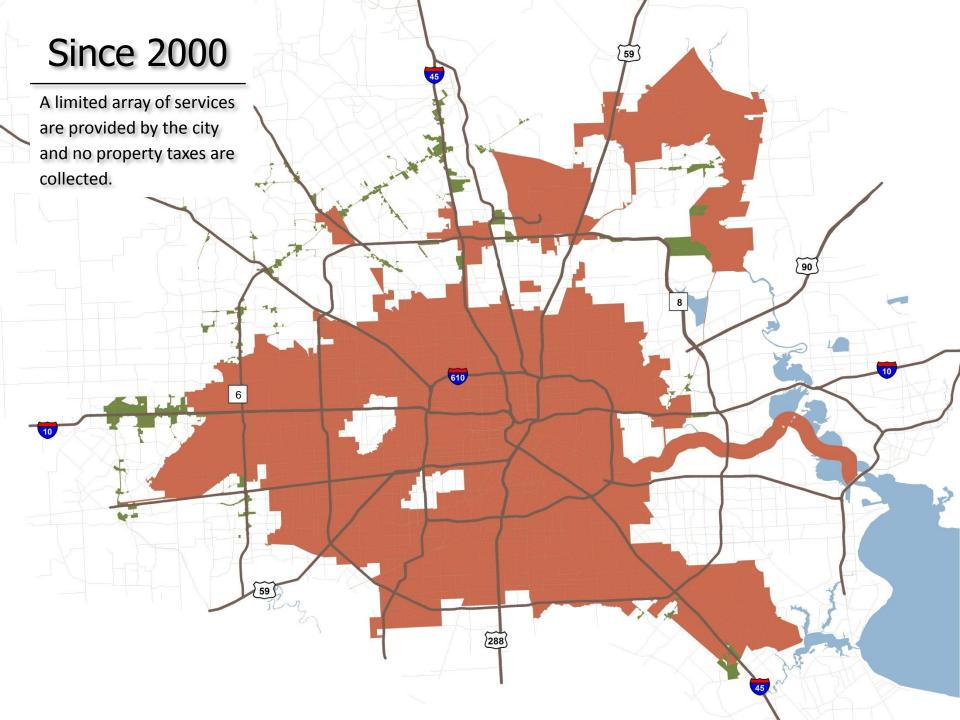
8

90

10

A Limited Purpose Annexation is one in which the city annexes territory through an agreement with the utility district that provides water and sewer service to that territory.

6



Since 2000

59

8

90

10

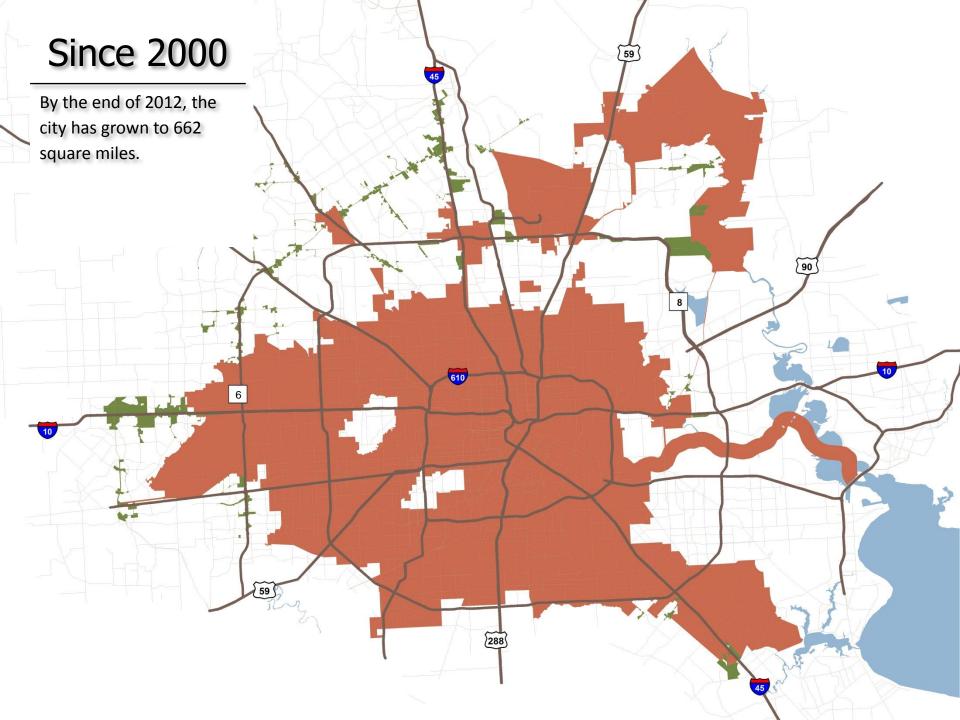
Instead, a sales tax is levied, the revenue from which the city typically splits with the district. The annexation usually only includes commercial property.

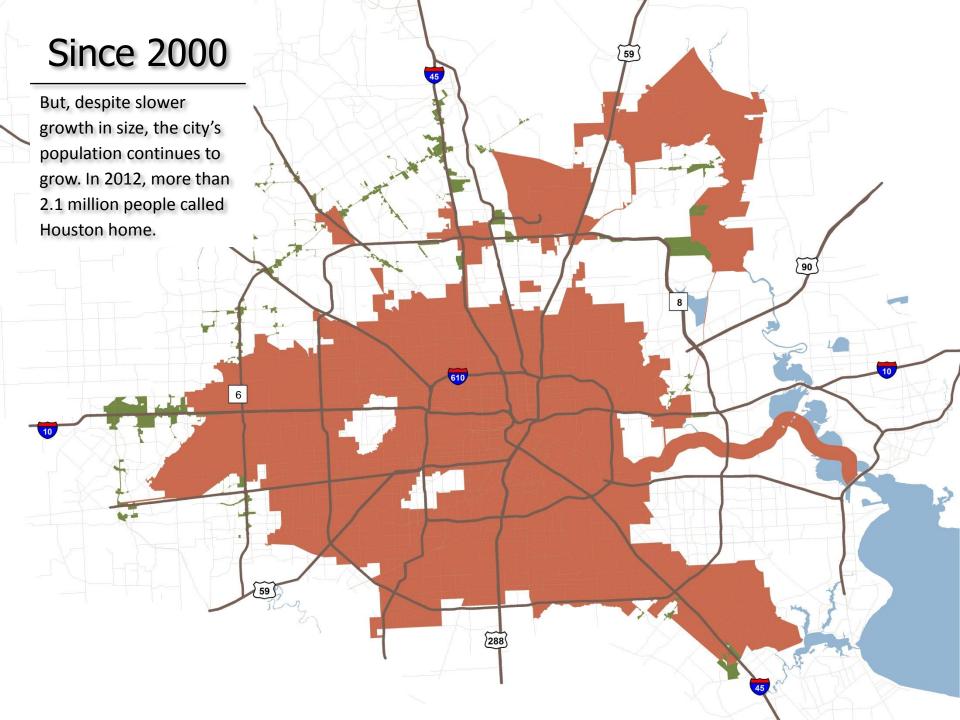
No.

6

59

610





For further information on annexation Visit our website at www.houstonplanning.com



Presented by the City of Houston Planning & Development Department